NOTICE!!

These documents have been scanned! Do not place un-scanned documents beneath this notice! Do not remove this notice from this file!

> GPO Jacket No. 560-102 Print Order 61540 Rise Business Services, LLC Job=AZ15 5/10/2019



Box Number = AZ15037



Claim Begin-End: AMC425055-AMC425058

1 Initial Receipt

United States Department of the Interior NTERE Bureau of Land Management

LANDS/RECREATION & PLANNING ONE N CENTRAL AVE PHOENIX, AZ 85004 -2203

Phone: 602-417-9200



Receipt

2898119

Transaction #: 2984713

Date of Transaction: 10/28/2013

CUSTOMER:

VULTURE PEAK GOLD INC

3370 N HAYDEN RD

STE 123-515

SCOTTSDALE, AZ 85251-6632 US

| LINE # | QTY | DESCRIPTION | REMARKS | UNIT PRICE | TOTAL | |
|-----------|-----------------|--|---------|---------------|--------|--|
| 1 | | LOCATABLE MINERALS / MINING CLAIMS- NEW,UNADJUD, ONE OR MORE AUTH NOS / NEW MINING CLAIM LOCATION FEE \$34 CASES: AMC425055/\$34.00, AMC425056/\$34.00, AMC425057/\$34.00, AMC425058/\$34.00 | | - n/a - | 136.00 | |
| 2 | 11 1 | LOCATABLE MINERALS / MINING CLAIMS- NEW,UNADJUD, ONE OR MORE AUTH NOS / NEW MINING CLAIM PROCESSING FEE \$15 CASES: AMC425055/\$15.00, AMC425056/\$15.00, AMC425057/\$15.00, AMC425058/\$15.00 | | - n/a - | 60.00 | |
| 3 | 4.00 | LOCATABLE MINERALS / MINING CLAIMS- NEW,UNADJUD, ONE OR MORE AUTH NOS / NEW MINING CLAIM MAINT FEE \$140 CASES: AMC425055/\$140.00, AMC425056/\$140.00, AMC425057/\$140.00, AMC425058/\$140.00 | | - n/a - | 560.00 | |
| | TOTAL: \$756.00 | | | | | |

PAYMENT INFORMATION

NOTE: Items will appear on credit card statement as "Bureau of Land Mgmt CO".

1 AMOUNT: 756.00 POSTMARKED: N/A

TYPE: CREDIT CARD RECEIVED: 09/23/2013

NAME: SMITH, MICHAEL
3370 N HAYDEN RD
STE 123-515
SCOTTSDALE AZ 85251-6632 US

CARD NO: XXXXXXXXXXXXXX5230 AUTH CODE: 028861

| NAME ON CARD: | MICHAEL R SMITH |
|------------------|-----------------|
| EXPIRES: | 02/2016 |
| SIGNATURE: | |

| v . | REMARKS | |
|---------------------------|---------|--|
| TEMPORARY RECEIPT #184515 | | |

This receipt was generated by the automated BLM Collections and Billing System and is a paper representation of a portion of the official electronic record contained therein.

NOTICE!!

These documents have been scanned!

Do not place un-scanned documents beneath this notice!

Do not remove this notice from this file!

GPO Jacket No. 560-102 Print Order 61540 Rise Business Services, LLC Job=AZ15 5/10/2019



Box Number= AZ15037



Claim Begin-End: AMC425055-AMC425058

2 Correspondence



NO DOCUMENTS FOUND

NO DOCUMENTS FOUND NO DOCUMENTS FOUND

NOTICE!!

These documents have been scanned! Do not place un-scanned documents beneath this notice! Do not remove this notice from this file!

> GPO Jacket No. 560-102 Print Order 61540 Rise Business Services, LLC Job=AZ15 5/10/2019



Box Number = AZ15037



Claim Begin-End: AMC425055-AMC425058

3 Transfers

THIS QUITCLAIM DEED, Executed this

Day of

424817 425055 424885 425238 424955 428309

By the following party, hereinafter to as GRANTOR.

BLM DATE STAMP:

Name:

VPG, Inc. (Roderick Prat)

Whose Address is:

36610 N 355th Ave

Wickenburg, AZ 85390-2092

To second party, hereinafter referred to as GRANTEE,

Name:

VPH LLC (Todd Beal)

Whose Address is:

36610 N 355th Ave

Wickenburg, AZ 85390-2092

WITNESSETH, That the said GRANTOR, for good consideration and the sum of Ten Dollars (\$10.00), paid by the GRANTEE, the receipt whereof is hereby acknowledged, does hereby remise, release and quitclaim unto the said GRANTEE forever, all the right, title, and claim which the said GRANTOR has in and to the following described mining claim, and improvements and appurtenances thereto in the County of: Maricopa, State of: Arizona, to wit:

MINING CLAIM: AMC 424817, TM 1; Located In Section 36, Township 6N, Range 6W

NO TRANSFER FEE NECESSARY EXEMPT From ARS 11-1133 and 11-1137 by ARS 11-1134 A-6

IN WITNESS WHEREOF, The said GRANTOR has signed and sealed these presents the day and year first above written. Signed, sealed and delivered in the presence of: Name:

Roderick Prat

Signature:

STATE OF COUNTY OF

ARIZONA

1AJARVAV MARICOPA

12/6/2016 On

before me,

Appeared

Roderick Prat

Personally known to me (or proved to me on the basis of satisfactory evidence) to be the person whose name is subscribed to me within instrument and acknowledged to me that he executed the same in his authorized capacity, and that by his signature on the instrument the person acted, executed the instrument.

WITNESS my hand and official seal. the From

Signature of Notary

Affiant Known Produced ID -CAMAD! AM Type of ID

(SE JEANNE F. MORRIS Notary Public - State of Arizona YAVAPAI COUNTY My Comm. Expires Oct. 2, 2018

NO. OF CLAIMS **AMOUNT** RECEIPT NO. INIT.

** BLM-ASO

10/2/2018 My Commission Expires:


| THIS QUITCLAIM | DEED, Executed this | Day of | | |
|--|---|--|--|--|
| By the following part | y, hereinafter to as GRAN | • | | A M/D. |
| Name: Whose Address is: | VPG, Inc. (Roderick Pra 36610 N 355th Ave Wickenburg, AZ 85390- | nt) | M DATE ST. | AMP: |
| To second party, here | inafter referred to as GRA | ANTEE, | | |
| Name: Whose Address is: | VPH LLC (Todd Beal) 36610 N 355 th Ave Wickenburg, AZ 85390- | -2092 | | -7 A 9:3 |
| (\$10.00), paid by the remise, release and que which the said GRAN | the said GRANTOR, for GRANTEE, the receipt want claim unto the said GRUTOR has in and to the for purtenances thereto in the | whereof is hereby ANTEE forever, llowing described | acknowledge all the right, t id mining clain | m of Ten Dollars d, does hereby itle, and claim n, and |
| MINING CLAIM: A | AMC 424818, TM 2; Loc | cated In Section | 36, Township | o 6N, Range 6W |
| IN WITNESS WHER | EOF, The said GRANTO | EXEMPT 1137 by Al | RS 11-1134 A | 1-1133 and 11- -6 |
| and year first above w | ritten. Signed, sealed and ck Prat Signature | delivered in the | presence of: | presents the day |
| Personally known to r | ARIZONA MARICOPA before ck Prat me (or proved to me on the libed to me within instrum | e me,e e basis of satisfac | ctory evidence | e) to be the person |
| same in his authorized executed the instrume WITNESS my hand a | l capacity, and that by his nt. | signature on the | instrument the | e person acted, |
| Signature of Notary | | Affiant Type of ID | Known | Produced ID |
| JEANN Notary Page YAM | E F. MORRIS Ic - State of Arizona PAI COUNTY | | | |

| THIS QUITCLAIM I | DEED, Executed this | Day of | |
|--|--|--|---|
| By the following part | y, hereinafter to as GRAN | · · · · · · · · · · · · · · · · · · · | M DATE STAMP: |
| Name: Whose Address is: | VPG, Inc. (Roderick Pra 36610 N 355 th Ave Wickenburg, AZ 85390- | t) | WIDATE STAMP: |
| To second party, here | inafter referred to as GRA | NTEE, | |
| Name: Whose Address is: | VPH LLC (Todd Beal) 36610 N 355 th Ave Wickenburg, AZ 85390- | 2092 | |
| (\$10.00), paid by the remise, release and qu which the said GRAN | GRANTEE, the receipt watclaim unto the said GRATOR has in and to the fol | hereof is hereby ANTEE forever, lowing described | ion and the sum of Ten Dollars acknowledged, does hereby all the right, title, and claim d mining claim, and ricopa, State of: Arizona, to wit: |
| MINING CLAIM: A | AMC 424885, TM 3; Loc | ated In Section | 36, Township 6N, Range 6W |
| | | EXEMPT | SFER FEE NECESSARY From ARS 11-1133 and 11- RS 11-1134 A-6 |
| and year first above w | EOF, The said GRANTO ritten. Signed, sealed and ck Prat Signature: | delivered in the | d sealed these presents the day presence of: |
| whose name is subscrisame in his authorized executed the instrume WITNESS my hand at the control of the control | ck Prat ne (or proved to me on the ibed to me within instrum I capacity, and that by his nt. nd official seal. | me, e basis of satisfacent and acknowlesignature on the Affiant | ctory evidence) to be the person edged to me that he executed the instrument the person acted, Known Produced ID |
| Signature of Notary | | Type of ID | CAMADIAN T.D. |
| Notary Publi | E.F. MORRIS lic - State of Arizona PAI COUNTY Expires Oct. 2, 2018 | | |

My Commission Expires: 10 12120パ

| . | QUIT CL | AIM DEED | |
|---------------------------------------|--|---|---|
| THIS QUITCLAIM | DEED, Executed this | Day of | |
| By the following par | rty, hereinafter to as GRAN | ITOR, BLM DAT | E CTAMD. |
| Name: Whose Address is: | VPG, Inc. (Roderick Pra 36610 N 355th Ave | | E STAMP: |
| | Wickenburg, AZ 85390- | 2092 | 2016 |
| To second party, her | einafter referred to as GRA | ANTEE, | |
| Name: | VPH LLC (Todd Beal) | | |
| Whose Address is: | 36610 N 355 th Ave | 2002 | |
| | Wickenburg, AZ 85390- | 2092 | |
| which the said GRA improvements and a | nuitclaim unto the said GRANTOR has in and to the folloppurtenances thereto in the AMC 424819, TM 4; Local | lowing described mining County of: Maricopa , S | g claim, and State of: Arizona , to wit: |
| | | NO TRANSFER FIEXEMPT From A 1137 by ARS 11-11 | RS 11-1133 and 11- |
| and year first above | REOF, The said GRANTO written. Signed, sealed and rick Prat Signature: | delivered in the presence | these presents the day e of: |
| STATE OF | ARIZONA | | |
| COUNTY OF | MARICOPA YAYAQA | i | |
| On Ialula | - | me, — | |
| | rick Prat | hasis of actions | |
| whose name is subsc | me (or proved to me on the ribed to me within instruments | ent and acknowledged to | me that he executed the |
| same in his authorize | ed capacity, and that by his | signature on the instrume | ent the person acted. |
| executed the instrum | ent. | _ | 1 |


Affiant Known Produced ID Type of ID CONFORM TO



WITNESS my hand and official seal.

10/2/2014 My Commission Expires: _


| BLM DATE STAMP: Name: VPG, Inc. (Roderick Prat) Whose Address is: 36610 N 355th Ave Wickenburg, AZ 85390-2092 To second party, hereinafter referred to as GRANTEE, Name: VPH LLC (Todd Beal) Whose Address is: 36610 N 355th Ave Wickenburg, AZ 85390-2092 WITNESSETH, That the said GRANTOR, for good consideration and the sum of Ten Dellars (\$10.00), paid by the GRANTEE, the receipt whereof is hereby acknowledged, does hereby remise, release and quitelaim unto the said GRANTEE forever, all the right, title, and claim which the said GRANTOR has in and to the following described mining claim, and improvements and appurtenances thereto in the County of: Maricopa, State of: Arizona, to wit MINING CLAIM: AMC 424820, TM 5; Located In Section 31, Township 6N, Range 5W and Section 36, Township 6N, Range 6W NO TRANSFER FEE NECESSARY EXEMPT From ARS 11-1133 and 11-1137 by ARS 11-1134 A-6 IN WITNESS WHEREOF, The said GRANTOR has signed and sealed these presents the day and year first above written. Signed, sealed and delivered in the presence of: Name: Roderick Prat Signature: LETERORY STATE OF ARIZONA COUNTY OF MARICOPA (ANGOR) On ARICOPA (ANGOR) | | | | | | | |
|---|--|--|---|---|---|---------------------------------------|---|
| Name: VPG, Inc. (Roderick Prat) Whose Address is: 36610 N 355th Ave Wickenburg, AZ 85390-2092 To second party, hereinafter referred to as GRANTEE, Name: VPH LLC (Todd Beal) Whose Address is: 36610 N 355th Ave Wickenburg, AZ 85390-2092 WITNESSETH, That the said GRANTOR, for good consideration and the sum of Ten Dollars (\$10.00), paid by the GRANTEE, the receipt whereof is hereby acknowledged, does hereby remise, release and quitclaim unto the said GRANTEE forever, all the right, title, and claim which the said GRANTOR has in and to the following described mining claim, and improvements and appurtenances thereto in the County of: Maricopa, State of: Arizona, to wit MINING CLAIM: AMC 424820, TM 5; Located In Section 31, Township 6N, Range 5W and Section 36, Township 6N, Range 6W NO TRANSFER FEE NECESSARY EXEMPT From ARS 11-1133 and 11- 1137 by ARS 11-1134 A-6 IN WITNESS WHEREOF, The said GRANTOR has signed and sealed these presents the day and year first above written. Signed, sealed and delivered in the presence of: Name: Roderick Prat Signature: ARIZONA COUNTY OF ON ARRICOPA ON ARRICOPA COUNTY OF ON ARRICOPA ON ARRICOPA COUNTY OF ON | THIS QUITCLAIM | DEED, Executed the | his | Day of | | | |
| Name: VPG, Inc. (Roderick Prat) Whose Address is: 36610 N 355th Ave Wickenburg, AZ 85390-2092 To second party, hereinafter referred to as GRANTEE, Name: VPH LLC (Todd Beal) Whose Address is: 36610 N 355th Ave Wickenburg, AZ 85390-2092 WITNESSETH, That the said GRANTOR, for good consideration and the sum of Ten Dellars (\$10.00), paid by the GRANTEE, the receipt whereof is hereby acknowledged, does hereby remise, release and quitclaim unto the said GRANTEE forever, all the right, title, and claim which the said GRANTOR has in and to the following described mining claim, and improvements and appurtenances thereto in the County of: Maricopa, State of: Arizona, to wit MINING CLAIM: AMC 424820, TM 5; Located In Section 31, Township 6N, Range 5W and Section 36, Township 6N, Range 6W NO TRANSFER FEE NECESSARY EXEMPT From ARS 11-1133 and 11- 1137 by ARS 11-1134 A-6 IN WITNESS WHEREOF, The said GRANTOR has signed and sealed these presents the day and year first above written. Signed, sealed and delivered in the presence of: Name: Roderick Prat Signature: Little County of MARICOPA ON ARIZONA COUNTY OF ARIZONA COUNTY OF MARICOPA Personally known to me (or proved to me on the basis of satisfactory evidence) to be the person whose name is subscribed to me within instrument and acknowledged to me that he executed the same in his authorized capacity, and that by his signature on the instrument the person acted, executed the instrument. Affiant Known Produced ID | By the following part | ty, hereinafter to as | GRANTO | • | 3 | | |
| To second party, hereinafter referred to as GRANTEE, Name: VPH LLC (Todd Beal) Whose Address is: 36610 N 355th Ave | | 36610 N 355th Av | /e | | AM DATE ST | 'AMP: | . 21 |
| Name: VPH LLC (Todd Beal) Whose Address is: 36610 N 355th Ave Wickenburg, AZ 85390-2092 WITNESSETH, That the said GRANTOR, for good consideration and the sum of Ten Dollars (\$10.00), paid by the GRANTEE, the receipt whereof is hereby acknowledged, does hereby remise, release and quitclaim unto the said GRANTEE forever, all the right, title, and claim which the said GRANTOR has in and to the following described mining claim, and improvements and appurtenances thereto in the County of: Maricopa, State of: Arizona, to wit MINING CLAIM: AMC 424820, TM 5; Located In Section 31, Township 6N, Range 5W and Section 36, Township 6N, Range 6W NO TRANSFER FEE NECESSARY EXEMPT From ARS 11-1133 and 11- 1137 by ARS 11-1134 A-6 IN WITNESS WHEREOF, The said GRANTOR has signed and sealed these presents the day and year first above written. Signed, sealed and delivered in the presence of: Name: Roderick Prat Signature: STATE OF ARIZONA COUNTY OF MARTICOPA On ALICONE Appeared Roderick Prat Personally known to me (or proved to me on the basis of satisfactory evidence) to be the person whose name is subscribed to me within instrument and acknowledged to me that he executed the same in his authorized capacity, and that by his signature on the instrument the person acted, executed the instrument. WITNESS my hand and official seal. Affiant Known Produced ID | To second party, here | einafter referred to | as GRANT | EE, | | | 330 |
| NO TRANSFER FEE NECESSARY EXEMPT From ARS 11-1133 and 11- 1137 by ARS 11-1134 A-6 IN WITNESS WHEREOF, The said GRANTOR has signed and sealed these presents the day and year first above written. Signed, sealed and delivered in the presence of: Name: Roderick Prat Signature: LETTERIO STATE OF ARIZONA COUNTY OF MARICOPA On LALCOLO before me, Appeared Roderick Prat Personally known to me (or proved to me on the basis of satisfactory evidence) to be the person whose name is subscribed to me within instrument and acknowledged to me that he executed the same in his authorized capacity, and that by his signature on the instrument the person acted, executed the instrument. WITNESS my hand and official seal. Affiant Known Produced ID | Whose Address is: WITNESSETH, That (\$10.00), paid by the remise, release and que which the said GRAN | 36610 N 355th Av Wickenburg, AZ the said GRANTO GRANTEE, the re uitclaim unto the sa NTOR has in and to | Ve 85390-2092 OR, for good sceipt where aid GRANT o the follow | d considerate of is hereby EE forever, ing describe | acknowledge, all the right, ed mining claim | ed, does he title, and o m, and | Dollars ereby claim |
| EXEMPT From ARS 11-1133 and 11- 1137 by ARS 11-1134 A-6 IN WITNESS WHEREOF, The said GRANTOR has signed and sealed these presents the day and year first above written. Signed, sealed and delivered in the presence of: Name: Roderick Prat Signature: LETTERED STATE OF ARIZONA COUNTY OF MARICOPA On 12 1206 before me, Appeared Roderick Prat Personally known to me (or proved to me on the basis of satisfactory evidence) to be the person whose name is subscribed to me within instrument and acknowledged to me that he executed the same in his authorized capacity, and that by his signature on the instrument the person acted, executed the instrument. WITNESS my hand and official seal. Affiant Known Produced ID | MINING CLAIM: A and Section 36, Tow | AMC 424820, TM nship 6N, Range | 5; Located | In Section | 31, Townshi | p 6N, Rai | nge 5W |
| and year first above written. Signed, sealed and delivered in the presence of: Name: Roderick Prat Signature: Lettleral STATE OF ARIZONA COUNTY OF MARICOPA On 12 (12016 before me, Appeared Roderick Prat Personally known to me (or proved to me on the basis of satisfactory evidence) to be the person whose name is subscribed to me within instrument and acknowledged to me that he executed the same in his authorized capacity, and that by his signature on the instrument the person acted, executed the instrument. WITNESS my hand and official seal. Affiant Known Produced ID | | | | EXEMPT | From ARS 1 | 1-1133 ar | |
| COUNTY OF MARICOPA Defore me, Appeared Roderick Prat Personally known to me (or proved to me on the basis of satisfactory evidence) to be the person whose name is subscribed to me within instrument and acknowledged to me that he executed the same in his authorized capacity, and that by his signature on the instrument the person acted, executed the instrument. WITNESS my hand and official seal. Affiant Known Produced ID | and year first above v | vritten. Signed, sea | led and deli | vered in the | d sealed these presence of: | presents | the day |
| Signature of Notary Type of ID CAMADIAN TO | COUNTY OF On Appeared Roderi Personally known to r whose name is subscr same in his authorized executed the instrume WITNESS my hand a | MARICOPA other ck Prat ne (or proved to m ibed to me within if capacity, and that nt. | before me, e on the bas instrument a | sis of satisfand acknow ature on the | ledged to me to instrument the Known | that he exe ne person a Produce | ecuted the acted, |
| | Signature of Notary | | | Type of ID | CAMADIA | +N +D | <u>, , , , , , , , , , , , , , , , , , , </u> |



| THIS QUITCLAIM I | DEED, Executed this | Day of | | | | |
|---|--|----------------------------------|--|---------------------|--|--|
| By the following part | y, hereinafter to as GRANT | • | M DATE STA | MD. | | |
| Name: Whose Address is: | VPG, Inc. (Roderick Prat) 36610 N 355th Ave Wickenburg, AZ 85390-2 | | M DATE STA | | 2016 [| |
| To second party, here | inafter referred to as GRAI | NTEE, | | | N=030 | |
| Name: Whose Address is: WITNESSETH, That (\$10.00), paid by the | VPH LLC (Todd Beal) 36610 N 355th Ave Wickenburg, AZ 85390-2 the said GRANTOR, for g GRANTEE, the receipt wh | ood considerati | on and the sun | n of Ten | A - ○C 2 ○Dollar | THE PARTY OF THE P |
| remise, release and que which the said GRAN | uitclaim unto the said GRA ITOR has in and to the follo purtenances thereto in the C | NTEE forever, owing described | all the right, tit d mining claim | tle, and o | claim | |
| MINING CLAIM: A | AMC 424821, TM 6; Loca | ted In Section | 31, Township | 6N, Rai | nge 5 | W |
| | | EXEMPT | SFER FEE NE From ARS 11- RS 11-1134 A- | -1133 aı | | - |
| and year first above w | REOF, The said GRANTOR vritten. Signed, sealed and cock Prat Signature: | thas signed and lelivered in the | 1 sealed these p presence of: | resents | the da | ay |
| Appeared Roderi Personally known to rewhose name is subscr same in his authorized executed the instrume WITNESS my hand a | | me, — basis of satisfact | edged to me tha | at he exe person | ecuted, | d the |
| (SEAL) | | 1) PO 01 ID | | - • • | - | - |


JEANNE F. MORRIS
Notary Page C - State of Arizona
YAMAPAI COUNTY
My Comm. Expires Oct. 2, 2018

| THIS QUITCLAIM I | | | | | |
|--|---|---|---|-------------------------------------|--------------------------------------|
| ~ | DEED, Executed this | Day of | | | |
| By the following part | y, hereinafter to as GRANT | * | | MD. | |
| Name: Whose Address is: | VPG, Inc. (Roderick Prat) 36610 N 355 th Ave Wickenburg, AZ 85390-20 | | M DATE STAI | 2016 DEC - 7 | |
| To second party, here | inafter referred to as GRAN | ITEE, | | 3 4 | |
| Name: Whose Address is: | VPH LLC (Todd Beal) 36610 N 355 th Ave Wickenburg, AZ 85390-20 | | erene ek menge | A 9: 29 | - 17 - 7d - 7d - 7d - 7d |
| (\$10.00), paid by the remise, release and que which the said GRAN | the said GRANTOR, for go GRANTEE, the receipt who aitclaim unto the said GRAN ITOR has in and to the follo purtenances thereto in the C | ereof is hereby a NTEE forever, a wing described | acknowledged, all the right, titl I mining claim, | does hereby le, and clain and | y 1 |
| | | | | | |
| MINING CLAIM: A and Section 35, Tow | AMC 424822, TM 7; Locat nship6N, Range 5W | ed In Section 3 | 36, Township (| 6N, Range | 6W |
| | | NO TRANS | 36, Township (SFER FEE NEC From ARS 11- RS 11-1134 A-6 | CESSARY 1133 and 1 | |
| IN WITNESS WHER and year first above w | | NO TRANS EXEMPT I 1137 by AF has signed and elivered in the | SFER FEE NEC From ARS 11- RS 11-1134 A-6 I sealed these pa | CESSARY 1133 and 1 | 1- |



My Commission Expires: DIZIZOIS

| | (| QUIT CLA | IM DEI | ED | | | |
|---|---|--|-------------------------------------|--|--------------------------------------|-----------------|--------------------------|
| THIS QUITCLAIM | DEED, Execute | ed this | Day of | | | | |
| By the following par | ty, hereinafter to | o as GRANT(| OR, | BLM DATE ST | rand. | | |
| Name: Whose Address is: | VPG, Inc. (Ro 36610 N 355 th Wickenburg, A | Ave | 92 | DLM DATES | | ZOU DEC | |
| To second party, here | einafter referred | to as GRAN | TEE, | | * | | |
| Name: Whose Address is: | VPH LLC (To 36610 N 355 th Wickenburg, A | Ave | 92 | ^ | | A \$ 29 | 7-1 7-1 7-1 7-1 |
| WITNESSETH, That (\$10.00), paid by the remise, release and q which the said GRAN improvements and approvements and approvements. | GRANTEE, the uitclaim unto the NTOR has in an | e receipt when ne said GRAN nd to the follow | reof is he TEE fore wing desc | reby acknowledg ever, all the right, cribed mining cla | ged, does l title, and im, and | hereby claim | 7 L |
| MINING CLAIM: A Township 6N, Rang | | ГМ 8; Locate | ed In Sec | tion 36, Section | 26 and S | ection | 35, |
| | | | EXEM | RANSFER FEE N IPT From ARS by ARS 11-1134 | 11-1133 ส | | l- |
| IN WITNESS WHER and year first above v Name: Roder | REOF, The said written. Signed, ick Prat | GRANTOR I sealed and de Signature: | has signe livered ir | d and sealed thes the presence of: | e presents | s the d | ay |
| STATE OF COUNTY OF On 2016 Appeared Roder Personally known to whose name is subsersame in his authorize executed the instrume WITNESS my hand a | ribed to me with d capacity, and ent. And official seal | nin instrument that by his sig | e, asis of sa t and ackr | nowledged to me in the instrument t | that he ex | xecute acted | d the |
| Signature of Notary | <u>,,,,,,,,,,,,,,,,,,,,,,,,,,,,,,,,,,,,,</u> | | Type o | | | | _ |



| THIS QUITCLAIM | DEED, Execut | ed this | Day of | | | | |
|--|--|---|---|---|----------------------------------|-------------------------|----------------|
| By the following par | ty, hereinafter t | to as GRANTO | | | 71 7 A 74 /6 10 | . | |
| Name: | VPG, Inc. (R | oderiak Prot) | B | LM DATE S | TAMP | ': | |
| Whose Address is: | 36610 N 355 | , | | | | | 2.13 |
| Whose Hualess is. | | AZ 85390-209 | 92 | | and the | 2 | \subseteq |
| | | | - | | [11] C. / | = | 75> 1 |
| To second party, her | einafter referred | d to as GRAN | ГЕЕ, | | | | SALT THOS |
| Name: | VPH LLC (T | odd Beal) | | | | | 1 |
| Whose Address is: | 36610 N 355t | h Ave | | | 1-1 | > | السين |
| | Wickenburg, | AZ 85390-209 | 92 | | antinum Maring | 3: | -11 |
| WITNESSETH, Tha | t the said GR A | NTOR for go | nd considers | ution and the | um of | دئے. | |
| (\$10.00), paid by the remise, release and q which the said GRAI improvements and approvements and approvements. | e GRANTEE, the puitclaim unto the NTOR has in ar | ne receipt when the said GRAN and to the follow | eof is hereb TEE forever ving describ | y acknowledg r, all the right ed mining cla | ged, do , title, a im, and | es here and cla d | eby aim |
| MINING CLAIM: 6N, Range 6W | AMC 424824, | TM 9; Locate | d In Section | n 25 and Sect | tion 26 | , Tow | nship |
| | | | | | | | |
| | | | | NSFER FEE 1 | | | |
| | | | | From ARS | | 53 and | 111- |
| | | | 1137 by A | ARS 11-1134 | A-0 | | |
| IN WITNESS WHEI | REOF, The said | GRANTOR I | nas signed a | nd sealed thes | se prese | ents th | e dav |
| and year first above | written. Signed, | sealed and de | livered in th | e presence of | ; | | · · · · · · · |
| | rick Prat | Signature: | | <i>t</i> | | | |
| STATE OF COUNTY\OF\ | ARIZONA MARICOPA | VANDOR | í | | | | |
| On 12/1 1201 | 16 | before me | . | | | | |
| Appeared Roder | ick Prat — | | | | | | |
| Personally known to | me (or proved t | to me on the ba | asis of satisf | actory eviden | ce) to l | be the | person |
| whose name is subsc | ribed to me with | hin instrument | and acknow | vledged to me | that he | e exec | uted th |
| same in his authorize | d capacity, and | that by his sig | nature on th | e instrument | the per | son ac | ted, |
| executed the instrume | ent. | | | | _ | | |
| WITNESS my hand a | and official seal | l . | | | | | |
| funition | vo~ | ~~ | Affiant | Known | | duced | ID |
| Signature of Notary | | | Type of II |) CUNUD! | AV | まり | |
| Notary Public YAVAP | F. MORRIS - State of Arizona AI COUNTY Expires Oct. 2, 2018 | | | | | | |

THIS QUITCLAIM DEED, Executed this

Day of

By the following party, hereinafter to as GRANTOR,

BLM DATE STAMP:

Name:

VPG, Inc. (Roderick Prat)

Whose Address is:

36610 N 355th Ave

Wickenburg, AZ 85390-2092

To second party, hereinafter referred to as GRANTEE,

Name:

VPH LLC (Todd Beal)

Whose Address is:

36610 N 355th Ave

Wickenburg, AZ 85390-2092

WITNESSETH, That the said GRANTOR, for good consideration and the sum of Ten Dollars (\$10.00), paid by the GRANTEE, the receipt whereof is hereby acknowledged, does hereby remise, release and quitclaim unto the said GRANTEE forever, all the right, title, and claim which the said GRANTOR has in and to the following described mining claim, and improvements and appurtenances thereto in the County of: Maricopa, State of: Arizona, to wit:

MINING CLAIM: AMC 424825, TM 10; Located In Section 25 and Section 36, Township 6N, Range 6W

> NO TRANSFER FEE NECESSARY EXEMPT From ARS 11-1133 and 11-1137 by ARS 11-1134 A-6

IN WITNESS WHEREOF, The said GRANTOR has signed and sealed these presents the day and year first above written. Signed, sealed and delivered in the presence of:

Name:

Roderick Prat

Signature:

STATE OF

ARIZONA

VANGORI MARICOPA

COUNTY OF On 12/6/2016

before me.

Appeared

Roderick Prat

Personally known to me (or proved to me on the basis of satisfactory evidence) to be the person whose name is subscribed to me within instrument and acknowledged to me that he executed the same in his authorized capacity, and that by his signature on the instrument the person acted. executed the instrument.

WITNESS my hand and official seal.

June F Mon

Known Affiant Type of ID

Produced ID² CAMADIAY

Signature of Notary

JEANNE F. MORRIS Notary Public - State of Arizona YAVAPAI COUNTY My Comm. Expires Oct. 2, 2018

10/2/2018 My Commission Expires:

| | Qī | JIT CLAII | M DEED | | | | |
|---|--|---|--|--|----------------------------------|-----------------|-----------|
| THIS QUITCLAIM | DEED, Executed | this | Day of | | | | |
| By the following par | ty, hereinafter to a | as GRANTO | • | | MD. | | |
| Name: Whose Address is: | VPG, Inc. (Rode 36610 N 355th A Wickenburg, AZ | ve | | M DATE STA | AMP: | 2015 | |
| To second party, her | einafter referred to | o as GRANT | EE, | | | L - 330 | IN ALC |
| Name: Whose Address is: WITNESSETH, That (\$10.00), paid by the remise, release and quite the said GRAI improvements and approvements and approvements. | GRANTEE, the uitclaim unto the NTOR has in and | TOR, for good receipt where said GRANT to the follow | d consideration of is hereby EE forever, ing described | acknowledged all the right, tit I mining claim | , does he tle, and o , and | Dollar creby | |
| MINING CLAIM: | AMC 424826, TN | A 11; Locate | NO TRANS | 36, Township SFER FEE NE From ARS 11- RS 11-1134 A- | CESSAI -1133 ar | RY | |
| IN WITNESS WHEN and year first above when Name: Roder | written. Signed, se | RANTOR hat aled and deli | as signed and | sealed these p | | the day | y |
| STATE OF COUNTY OF On 12/1/2016 Appeared Roder Personally known to whose name is subsessame in his authorize executed the instrume WITNESS my hand a | ick Prat me (or proved to ribed to me within d capacity, and the | instrument a | ınd acknowle | edged to me tha | at he exe | ecuted | on the |
| Signature of Notary | | | AffiantType of ID_ | Known CANASIA | Produce | d ID | ~ |



| THIS QUITCLAIM I | DEED, Executed this | Day of | | | |
|--|--|--|---|-------------------------------------|---------------|
| By the following part | y, hereinafter to as GRAN | • | | N/D | |
| Name: Whose Address is: | VPG, Inc. (Roderick Prat) 36610 N 355th Ave Wickenburg, AZ 85390-2 |) | LM DATE STA | | |
| To second party, here | inafter referred to as GRAI | NTEE, | | | |
| Name: Whose Address is: | VPH LLC (Todd Beal) 36610 N 355th Ave Wickenburg, AZ 85390-2 | 092 | | Ē, | 7 A 9 20 |
| (\$10.00), paid by the remise, release and que which the said GRAN | the said GRANTOR, for g GRANTEE, the receipt wh uitclaim unto the said GRA ITOR has in and to the follopurtenances thereto in the G | ereof is hereb NTEE foreve owing describ | y acknowledged, r, all the right, tit eed mining claim, | , does her le, and cla , and | eby aim |
| MINING CLAIM: A | AMC 424955, TM 12; Loc | ated In Secti | on 36, Township | 6N, Ran | ıge 6W |
| | | EXEMP | NSFER FEE NEO F From ARS 11- ARS 11-1134 A-O | -1133 and | |
| and year first above w | EOF, The said GRANTOR rritten. Signed, sealed and o ck Prat Signature: | R has signed a lelivered in the | e presence of: | resents th | e day |
| Appeared Roderi Personally known to r whose name is subscri | ck Prat ———————————————————————————————————— | basis of satist nt and acknow ignature on the Affiant | vledged to me that the instrument the | at he exec person ac Produced | uted the ted, |
| | | Type of II | DHO WITH | 0 | |
| (S) (D) (S) Notary Par | IE F. MORRIS Mic - State of Arizona APAI COUNTY | | | | |

| | ` | ZOII OLMII | | | | |
|--|---|--|--|---|--|---------------|
| THIS QUITCLAIM | DEED, Execute | ed this | Day of | | | |
| By the following part | y, hereinafter to | o as GRANTO | • | | TAND. | |
| Name: Whose Address is: | VPG, Inc. (Ro 36610 N 355 th Wickenburg, A | , | | LM DATE S | TAMP: | 2016 0 |
| To second party, here | inafter referred | l to as GRANT | EE, | | | 000 - 7 |
| Name: Whose Address is: | VPH LLC (To 36610 N 355 th Wickenburg, A | | 2 | | AELZHA | -1 A 9 20 |
| WITNESSETH, That (\$10.00), paid by the remise, release and que which the said GRAN improvements and ap | GRANTEE, the uitclaim unto the UTOR has in an | e receipt where the said GRANT d to the follow | eof is hereb FEE forevering describ | y acknowledg r, all the right ed mining cla | ged, does he , title, and c aim, and | ereby laim |
| MINING CLAIM: A 6N, Range 6W | MC 424956, T | ΓM 13; Locate | ed In Section | on 25 and Se | ction 36, To | ownship |
| | | | EXEMPI | NSFER FEE I F From ARS ARS 11-1134 | 11-1133 an | |
| IN WITNESS WHER and year first above w Name: Roderi | EOF, The said rritten. Signed, ck Prat | GRANTOR h sealed and del Signature: | as signed an ivered in the | nd sealed these presence of | se presents t | he day |
| STATE OF COUNTY OF On 121612014 Appeared Roderic Personally known to r whose name is subscrized same in his authorized | ne (or proved to ibed to me with | in instrument | sis of satisf and acknow | vledged to me | that he exe | cuted the |
| executed the instrume WITNESS my hand a | nt. nd official seal. | | | | | |
| Signature of Notary | | | Affiant Type of II | Known Carabi | Produce | |
| (SEAL) JEANNE | F. MORRIS | | | | | |

JEANNE F. MORRIS
Notary Public - State of Arizona
YAVAPAI COUNTY
My Comm. Expires Oct. 2, 2018

My Commission Expires: 101212018

THIS QUITCLAIM DEED, Executed this

Day of

By the following party, hereinafter to as GRANTOR,

BLM DATE STAMP:

Name:

VPG, Inc. (Roderick Prat)

Whose Address is:

36610 N 355th Ave

Wickenburg, AZ 85390-2092

To second party, hereinafter referred to as GRANTEE,

Name:

VPH LLC (Todd Beal)

Whose Address is:

36610 N 355th Ave

Wickenburg, AZ 85390-2092

WITNESSETH, That the said GRANTOR, for good consideration and the sum of Ten Dollars (\$10.00), paid by the GRANTEE, the receipt whereof is hereby acknowledged, does hereby remise, release and quitclaim unto the said GRANTEE forever, all the right, title, and claim which the said GRANTOR has in and to the following described mining claim, and improvements and appurtenances thereto in the County of: **Maricopa**, State of: **Arizona**, to wit:

MINING CLAIM: AMC 424957, TM 14 as Amended; Located In Section 25 and Section 36, Township 6N, Range 6W

NO TRANSFER FEE NECESSARY EXEMPT From ARS 11-1133 and 11-1137 by ARS 11-1134 A-6

IN WITNESS WHEREOF, The said GRANTOR has signed and sealed these presents the day and year first above written. Signed, sealed and delivered in the presence of:

Name:

Roderick Prat

Signature:

STATE OF COUNTY OF

ARIZONA

MARICOPA

YAUADAI

On 12/6/2016

before me,

Appeared

Roderick Prat

Personally known to me (or proved to me on the basis of satisfactory evidence) to be the person whose name is subscribed to me within instrument and acknowledged to me that he executed the same in his authorized capacity, and that by his signature on the instrument the person acted, executed the instrument.

WITNESS my hand and official seal.

Jame Foren

Affiant_
Type of ID

Known Produced ID

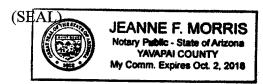
Signature of Notary

SEAI

JEANNE F. MORRIS

Notary Public - State of Arizona
YAVAPAI COUNTY
My Comm. Expires Oct. 2, 2018

| | · | | | | | | |
|--|---|---|---|--|---------------------------------------|------------------|------------------------|
| THIS QUITCLAIM | DEED, Execute | ed this | Day of | | | | |
| By the following par | ty, hereinafter to | o as GRANTO | - | | | | |
| Name: Whose Address is: | VPG, Inc. (Ro 36610 N 355 th Wickenburg, | Ave | | BLM DATE ST | · 4. | 20 H DI | |
| To second party, here | einafter referred | l to as GRAN | ГЕЕ, | | | DEC - 7 | - 175 - 67 - 575 |
| Name: Whose Address is: | VPH LLC (To 36610 N 355th Wickenburg, | Ave | 92 | | RUEZIK, AZIZONA | 1 A 9: 2° | |
| WITNESSETH, That (\$10.00), paid by the remise, release and q which the said GRAN improvements and approvements and approvements. | GRANTEE, th uitclaim unto th NTOR has in an | e receipt when he said GRAN d to the follov | reof is herel TEE foreve ving descril | by acknowledge er, all the right, t bed mining clair | ed, does he title, and o m, and | ereby claim | ırs |
| MINING CLAIM: 25, Township 6N, R | AMC 424958, T ange 6W | ГМ 15 as Am | ended; Lo | cated In Section | n 26 and | Section | n |
| | | | EXEMP | NSFER FEE N T From ARS 1 ARS 11-1134 A | 1-1133 a | | - |
| IN WITNESS WHER and year first above when the Name: Roder | REOF, The said written. Signed, ick Prat | GRANTOR I sealed and de Signature: | nas signed a livered in the | and sealed these he presence of: | presents | the da | y |
| STATE OF COUNTY OF On VZ/V/ZO16 Appeared Roder Personally known to whose name is subscrized same in his authorized executed the instrume WIINESS my hand a | ribed to me with d capacity, and ent. and official seal. | in instrument that by his sig | e, asis of satis and acknow | wledged to me t | hat he exe | ecuted acted, | l the |
| Signature of Notary | | · · · · · · · · · · · · · · · · · · · | | D CAHAD | | <u> </u> | |



My Commission Expires: 101212018

| THIS QUITCLAIM | DEED, Executed | l this | Day of | | | |
|---|--|---|--|--|--|-----------------------------------|
| By the following part | ty, hereinafter to | as GRANTO | • | | MD | |
| Name: Whose Address is: | VPG, Inc. (Roc 36610 N 355th A Wickenburg, A | Ave | | M DATE STAI | MP: | 2016 |
| To second party, here | einafter referred t | to as GRANT | EE, | | | DEC - 7 |
| Name: Whose Address is: | VPH LLC (Too 36610 N 355th A Wickenburg, A | Ave | 2 | | | DEC -1 A 9:2 |
| WITNESSETH, That (\$10.00), paid by the remise, release and quithing the said GRAN improvements and approvements are supplied to the said GRAN improvements and approvements are supplied to the said GRAN improvements and approvements are supplied to the said GRAN improvements and approvements are supplied to the said GRAN improvements and approvements are supplied to the said GRAN improvements and approvements are supplied to the said GRAN improvements and approvements are supplied to the said GRAN improvements and approvements are supplied to the said GRAN improvements are supplied to the said GRAN improvements and approvements are supplied to the said GRAN improvements are | GRANTEE, the uitclaim unto the NTOR has in and purtenances ther | receipt where said GRANT to the follow eto in the Co | eof is hereby a FEE forever, a ring described unty of: Mar i | acknowledged, all the right, titl mining claim, icopa, State of: | does her le, and cl and Arizon: | reby laim a , to wit |
| | | ; | EXEMPT I | FER FEE NEC From ARS 11- SS 11-1134 A-6 | 1133 an | |
| IN WITNESS WHER and year first above v Name: Roder | vritten. Signed, se | | ivered in the, | | resents tl _ | he day |
| STATE OF COUNTY OF On 12 12 12 14 Appeared Roderi Personally known to a whose name is subscr same in his authorized executed the instrume WITNESS my hand a | ck Prat me (or proved to ibed to me within a capacity, and thent. nd official seal. | n instrument | , sis of satisfac and acknowle nature on the i | dged to me that instrument the p | t he exec person a | cuted the |
| Signature of Notary | <u>~</u> | | AffiantType of ID | Known I | Produced | |
| Notan | NNE F. MORRIS / Pathic - State of Arizona YAVAPAI COUNTY mm. Expires Oct. 2, 2018 | | | | | |

My Commission Expires: 101212018

JEANNE F. MORRIS

Notary Public - State of Arizona

YAVAPAI COUNTY

My Comm. Expires Oct. 2, 2018

| | DEED, Executed this | Day of | | |
|---|---|--|---|----------------|
| By the following party | y, hereinafter to as GRAN | • | | |
| Name: Whose Address is: | VPG, Inc. (Roderick Prat) 36610 N 355th Ave Wickenburg, AZ 85390-2 |) | M DATE STAMP: | (: |
| To second party, here | inafter referred to as GRA | NTEE, | 2016 DEC - 7 FHICENIX. A | 1 |
| Name: Whose Address is: | VPH LLC (Todd Beal) 36610 N 355th Ave Wickenburg, AZ 85390-2 | | A & 2 | |
| (\$10.00), paid by the remise, release and que which the said GRAN | GRANTEE, the receipt whitclaim unto the said GRATOR has in and to the foll | nereof is hereby ANTEE forever, lowing describe | ion and the sum of Ten D&Ha acknowledged, does hereby all the right, title, and claim d mining claim, and ricopa, State of: Arizona, to | |
| MINING CLAIM. A | MC 425055 TM 18. Loc | antad Im Cantin | of Therese It on D | /XX/ |
| WILLIAM CEMENT. A | 101C 425055, 11VI 10, 120C | cateu in Section | n 26, Township 6N, Range | D VV |
| MANUS CHARIST. A | 423033, TWI 10, LUC | NO TRAN EXEMPT | SFER FEE NECESSARY From ARS 11-1133 and 11 RS 11-1134 A-6 | |
| IN WITNESS WHER and year first above w | EOF, The said GRANTOI | NO TRAN EXEMPT 1137 by A | SFER FEE NECESSARY From ARS 11-1133 and 11 RS 11-1134 A-6 d sealed these presents the date | - |
| IN WITNESS WHER and year first above w Name: Roderic STATE OF COUNTY OF On 12/16/2016 | EOF, The said GRANTOI ritten. Signed, sealed and ck Prat Signature: ARIZONA MARICOPA (AND POSITION) | NO TRAN EXEMPT 1137 by A R has signed and delivered in the | SFER FEE NECESSARY From ARS 11-1133 and 11 RS 11-1134 A-6 d sealed these presents the date | - |
| IN WITNESS WHER and year first above w Name: Roderic STATE OF COUNTY OF On 12/16/2016 Appeared Roderic Personally known to my whose name is subscri | EOF, The said GRANTOI ritten. Signed, sealed and ck Prat Signature: ARIZONA MARICOPA before ck Prat ne (or proved to me on the libed to me within instrumed capacity, and that by his sent. | NO TRAN EXEMPT 1137 by A R has signed and delivered in the Attitute me, basis of satisfarent and acknowledges | SFER FEE NECESSARY From ARS 11-1133 and 11 RS 11-1134 A-6 d sealed these presents the date | - ny son |



| ATE STAMP: ATE STAMP: Compared to the sum of Ten Dollars nowledged, does hereby ne right, title, and claim ning claim, and a, State of: Arizona, to we have the state of the |
|--|
| nd the sum of Ten Dollars nowledged, does hereby ne right, title, and claim ning claim, and |
| nd the sum of Ten Dollars nowledged, does hereby ne right, title, and claim ning claim, and |
| nd the sum of Ten Dollars nowledged, does hereby ne right, title, and claim ning claim, and |
| nd the sum of Ten Dollars nowledged, does hereby ne right, title, and claim ning claim, and |
| ne right, title, and claim ning claim, and |
| |
| and Section 26, Townshi |
| R FEE NECESSARY n ARS 11-1133 and 11- 1-1134 A-6 |
| led these presents the day ence of: |
| evidence) to be the persond to me that he executed the |
| _ |

(SEAL JEANNE F. MORRIS Notary Public - State of Arizona YAVAPAI COUNTY My Comm. Expires Oct. 2, 2018

| THIS QUITCLAIM | DEED, Executed this | Day of | | |
|--|---|---|--|--|
| By the following part | y, hereinafter to as GR | RANTOR, | BLM DATE STA | MD. |
| Name: Whose Address is: | VPG, Inc. (Roderick 36610 N 355 th Ave Wickenburg, AZ 853 | | DLM DATE STA | |
| To second party, here | inafter referred to as C | GRANTEE, | | DEC - |
| Name: Whose Address is: | VPH LLC (Todd Bea 36610 N 355 th Ave Wickenburg, AZ 853 | · | | LM AZ STAYE TEFIC 2016 DEC - 1 A 9: 2: Phyenix, anizona |
| (\$10.00), paid by the remise, release and que which the said GRAN | the said GRANTOR, GRANTEE, the receip uitclaim unto the said (NTOR has in and to the purtenances thereto in | ot whereof is he GRANTEE force of following description | ereby acknowledged ever, all the right, ti cribed mining claim | n of Ten Doffars rather than the control of the con |
| MINING CLAIM: A | AMC 425057, TM 20; | Located In Se | ection 35, Townshi | p 6N, Range 6W |
| | REOF, The said GRAN written. Signed, sealed | EXEN 1137 b UTOR has signe | | -1133 and 11- 6 |
| | ick Prat Signat | ure: | the presence of. | _ |
| Personally known to a whose name is subscr | ck Prat — me (or proved to me or ibed to me within instrict capacity, and that by ent. nd official seal. | rument and ack his signature of Affian | nowledged to me the | at he executed the |
| Notary P | NE F. MORRIS MIC - State of Arizona VAPAI COUNTY I. Expires Oct. 2, 2018 | | | |

| THIS QUITCLAIM I | DEED, Executed this | Day of | | |
|---|---|---|---|---|
| By the following part | y, hereinafter to as GRAN | • | | |
| Name: Whose Address is: | VPG, Inc. (Roderick Prat) 36610 N 355th Ave Wickenburg, AZ 85390-2 |) | M DATE ST | 201b |
| To second party, here | inafter referred to as GRA | NTEE, | | DENIX./ |
| Name: Whose Address is: | VPH LLC (Todd Beal) 36610 N 355 th Ave Wickenburg, AZ 85390-2 | 2092 | | ASIZUVA |
| (\$10.00), paid by the remise, release and que which the said GRAN | the said GRANTOR, for g GRANTEE, the receipt wh uitclaim unto the said GRA VTOR has in and to the foll purtenances thereto in the | nereof is hereby NTEE forever, lowing described | acknowledge all the right, t d mining clain | ed, does hereby title, and claim m, and |
| MINING CLAIM: A | AMC 425058, TM 21; Loc | cated In Section | 1 35, Townsh | nip 6N, Range 6W |
| | | EXEMPT | SFER FEE N From ARS 1 RS 11-1134 A | 1-1133 and 11- |
| and year first above w | REOF, The said GRANTOI written. Signed, sealed and sick Prat Signature: | delivered in the | d sealed these presence of: | presents the day |
| Personally known to a whose name is subscr same in his authorized executed the instrume WITNESS my hand a Signature of Notary | ck Prat — me (or proved to me on the ibed to me within instrumed capacity, and that by his sent. and official seal. | me, basis of satisfacent and acknowl | edged to me tinstrument the | that he executed the person acted, Produced ID |
| Notary Pub | E F. MORRIS fic - State of Arizona PAI COUNTY | | | |

Day of

| THIS | QUITCL | AIM DEE | ED, E | executed thi | s |
|------|--------|---------|-------|--------------|---|
| | | | | | |

By the following party, hereinafter to as GRANTOR,

BLM DATE STAMP:

Name:

VPG, Inc. (Roderick Prat)

Whose Address is:

36610 N 355th Ave

Wickenburg, AZ 85390-2092

To second party, hereinafter referred to as GRANTEE,

Name:

VPH LLC (Todd Beal)

Whose Address is:

36610 N 355th Ave

Wickenburg, AZ 85390-2092

WITNESSETH, That the said GRANTOR, for good consideration and the sum of Ten Dollars (\$10.00), paid by the GRANTEE, the receipt whereof is hereby acknowledged, does hereby remise, release and quitclaim unto the said GRANTEE forever, all the right, title, and claim which the said GRANTOR has in and to the following described mining claim, and improvements and appurtenances thereto in the County of: Maricopa, State of: Arizona, to wit:

MINING CLAIM: AMC 425238, TM 22 as Amended; Located In Section 25, Township 6N, Range 6W

> NO TRANSFER FEE NECESSARY EXEMPT From ARS 11-1133 and 11-1137 by ARS 11-1134 A-6

IN WITNESS WHEREOF, The said GRANTOR has signed and sealed these presents the day and year first above written. Signed, sealed and delivered in the presence of:

Name:

Roderick Prat

Signature:

STATE OF COUNTY, OF **ARIZONA MARICOPA**

VANAGAI

On 12/11/2016

before me,

Appeared

Roderick Prat -

Personally known to me (or proved to me on the basis of satisfactory evidence) to be the person whose name is subscribed to me within instrument and acknowledged to me that he executed the same in his authorized capacity, and that by his signature on the instrument the person acted. executed the instrument.

WITNESS my hand and official seal.

one From

Affiant Known Produced ID Type of ID CANDDIAN

Signature of Notary

JEANNE F. MORRIS Notary Public - State of Arizona

YAVAPAI COUNTY My Comm. Expires Oct. 2, 2018

My Commission Expires:)じにしいい

| | QUIT CLA | IM DEED | ' | |
|--|---|---|--|---|
| THIS QUITCLAIM | DEED, Executed this | Day of | | |
| By the following part | y, hereinafter to as GRANTO | | LM DATE STA | AMP• |
| Name: Whose Address is: | VPG, Inc. (Roderick Prat) 36610 N 355 th Ave Wickenburg, AZ 85390-20 | | DATE STA | \\\\ |
| To second party, here | inafter referred to as GRAN | TEE, | | |
| Name: Whose Address is: | VPH LLC (Todd Beal) 36610 N 355 th Ave Wickenburg, AZ 85390-20 | 92 | | LM AZ STATÜÜFFIC 2016 DEC - T A 9: 2 EMCENIX, ARIZJAA |
| (\$10.00), paid by the remise, release and quantum which the said GRAN | the said GRANTOR, for go GRANTEE, the receipt whe uitclaim unto the said GRAN NTOR has in and to the follo purtenances thereto in the C | reof is hereb ITEE forever wing describ | y acknowledged r, all the right, ti sed mining clain | d, does hereby itle, and claim n, and |
| MINING CLAIM: A 6N, Range 6W | AMC 425239, TM 23 as An | iended; Loc | ated In Section | 25, Township |
| | | EXEMP | NSFER FEE NE F From ARS 11 ARS 11-1134 A | 1-1133 and 11- |
| and year first above v | REOF, The said GRANTOR vritten. Signed, sealed and deick Prat Signature: | | | presents the day |
| Personally known to whose name is subscr | ick Prat — me (or proved to me on the bribed to me within instrumen d capacity, and that by his signt. and official seal. | ne, pasis of satist t and acknov | vledged to me th | hat he executed the person acted, Produced ID |
| Signature of Notary | | Type of II | CAHAD | OT HAV |



| THIS Q | UITCL | AIM I | DEED, | Executed | this |
|--------|-------|-------|-------|----------|------|
|--------|-------|-------|-------|----------|------|

Day of

By the following party, hereinafter to as GRANTOR,

BLM DATE STAMP:

Name:

VPG, Inc. (Roderick Prat)

Whose Address is:

36610 N 355th Ave

Wickenburg, AZ 85390-2092

To second party, hereinafter referred to as GRANTEE,

Name:

VPH LLC (Todd Beal)

Whose Address is:

36610 N 355th Ave

Wickenburg, AZ 85390-2092

ZLM AZ SIME JEFICE

2016 DEC -7 A & 28

MUZENIX, ANIZONA

WITNESSETH, That the said GRANTOR, for good consideration and the sum of Ten Dollars (\$10.00), paid by the GRANTEE, the receipt whereof is hereby acknowledged, does hereby remise, release and quitclaim unto the said GRANTEE forever, all the right, title, and claim which the said GRANTOR has in and to the following described mining claim, and improvements and appurtenances thereto in the County of: **Maricopa**, State of: **Arizona**, to wit:

MINING CLAIM: AMC 425240, TM 24 as Amended; Located In Section 25, Township 6N, Range 6W

NO TRANSFER FEE NECESSARY **EXEMPT From ARS 11-1133 and 11-1137 by ARS 11-1134 A-6**

IN WITNESS WHEREOF, The said GRANTOR has signed and sealed these presents the day and year first above written. Signed, sealed and delivered in the presence of:

Name:

Roderick Prat

Signature: Attlant

STATE OF COUNTY OF ARIZONA

MARICOPA

inger ver l

On 12/6/2016

before me,

Appeared

Roderick Prat

Personally known to me (or proved to me on the basis of satisfactory evidence) to be the person whose name is subscribed to me within instrument and acknowledged to me that he executed the same in his authorized capacity, and that by his signature on the instrument the person acted, executed the instrument.

WILTNESS my hand and official seal.

Janes now

Affiant

Known

Produced ID

Signature of Notary

Type of ID CAMADIAN

I routed I

JEANNE F. MORRIS
Notary Public - State of Arizona
YAMAPAI COUNTY
My Comm. Expires Oct. 2, 2018

My Commission Expires:

10/2/2018

| THIS QUITCLAIM | DEED, Execute | d this | Day of | | | |
|---|---|--|--|---|---|---------------------------|
| By the following part | y, hereinafter to | as GRANTO | | | 4 3 6 D | |
| Name: Whose Address is: | VPG, Inc. (Ro 36610 N 355 th Wickenburg, A | Ave | | M DATE STA | | |
| To second party, here | einafter referred | to as GRAN | ГЕЕ, | | First of First of Fir | . 390 878 |
| Name: Whose Address is: | VPH LLC (To 36610 N 355 th Wickenburg, A | Ave | 92 | | VROZIBY YIRBOHA | -1 A \$ 2 |
| WITNESSETH, That (\$10.00), paid by the remise, release and quite which the said GRAN improvements and approvements and approvements. | GRANTEE, the uitclaim unto th NTOR has in an | e receipt wher e said GRAN d to the follow | eof is hereby TEE forever, ving describe | acknowledged all the right, to d mining clain | m of Ten d, does he itle, and con, and | Dollars ereby claim |
| MINING CLAIM: A 6N, Range 6W | AMC 425241, T | TM 25 as Am | ended; Loca | ted In Section | ı 25, Tow | nship |
| | | | EXEMPT | SFER FEE NI From ARS 1: RS 11-1134 A | 1-1133 an | |
| IN WITNESS WHER and year first above v Name: Roder | | | | | presents t | he day |
| STATE OF COUNTY OF On 12162016 Appeared Roder Personally known to whose name is subscreame in his authorize executed the instrume WITNESS my hand a | ribed to me with d capacity, and ent. | in instrument that by his sig | e, asis of satisfa and acknowl | ledged to me th | hat he exe | ecuted the |
| Signature of Notary | W. | | Affiant Type of ID | Known CAMADI | Produce | ed ID |

My Commission Expires: 10/2/2018

JEANNE F. MORRIS Notary Public - State of Arizona YAVAPAI COUNTY My Comm. Expires Oct. 2, 2018

| THIS QUITCLAIM DEED, Executed this | Day of |
|--|--------|
| By the following party, hereinafter to as GRANTO | OR, |

Name:

VPG, Inc. (Roderick Prat)

Whose Address is:

36610 N 355th Ave

Wickenburg, AZ 85390-2092

To second party, hereinafter referred to as GRANTEE,

Name:

VPH LLC (Todd Beal)

Whose Address is:

36610 N 355th Ave

Wickenburg, AZ 85390-2092

WITNESSETH, That the said GRANTOR, for good consideration and the sum of Ten Pollars (\$10.00), paid by the GRANTEE, the receipt whereof is hereby acknowledged, does hereby remise, release and quitclaim unto the said GRANTEE forever, all the right, title, and claim which the said GRANTOR has in and to the following described mining claim, and improvements and appurtenances thereto in the County of: Maricopa, State of: Arizona, to wit:

MINING CLAIM: AMC 428309, TM 26; Located In Section 31, Township 6N, Range 5W and Section 36, Township 6N, Range 6W

NO TRANSFER FEE NECESSARY **EXEMPT From ARS 11-1133 and 11-1137 by ARS 11-1134 A-6**

BLM DATE STAMP:

IN WITNESS WHEREOF, The said GRANTOR has signed and sealed these presents the day and year first above written. Signed, sealed and delivered in the presence of:

Name:

Roderick Prat

Signature: Ktt (Lul)

STATE OF COUNTY, OF

ARIZONA MARICOPA 1) ANAPAI

On 12/6/2016

before me,

Appeared

Roderick Prat

Personally known to me (or proved to me on the basis of satisfactory evidence) to be the person whose name is subscribed to me within instrument and acknowledged to me that he executed the same in his authorized capacity, and that by his signature on the instrument the person acted, executed the instrument.

WITNESS my hand and official seal.


former mour

Affiant___Known_


Produced ID

Signature of Notary

Type of ID CAMADIAY



| | QUIT CLA | IM DEED | | | |
|--|--|---|--|---|-------------------------|
| THIS QUITCLAIM I | DEED, Executed this | Day of | | | |
| By the following part | y, hereinafter to as GRANTO | • | M DATE STA | MP: | |
| Name: Whose Address is: | VPG, Inc. (Roderick Prat) 36610 N 355 th Ave Wickenburg, AZ 85390-20 | | | <u> </u> | 2016 |
| To second party, here | inafter referred to as GRAN | TEE, | | | DEC |
| Name: Whose Address is: | VPH LLC (Todd Beal) 36610 N 355th Ave Wickenburg, AZ 85390-20 | 92 | | HOENIX, ARIZONA | -7 A 9 2 |
| (\$10.00), paid by the remise, release and que which the said GRAN | the said GRANTOR, for go GRANTEE, the receipt whe nitclaim unto the said GRANTOR has in and to the follopurtenances thereto in the C | reof is hereby ITEE forever, wing described | acknowledged, all the right, tit d mining claim, | of Ten l , does he le, and c , and | Dollars reby laim |
| | AMC 428310, TM 27; Loca nship 6N, Range 6W | ted In Section | ı 31, Township | 6N, Ra | nge 5W |
| | | EXEMPT | SFER FEE NEO From ARS 11- RS 11-1134 A-0 | -1133 an | |
| and year first above w | EOF, The said GRANTOR ritten. Signed, sealed and deck Prat Signature: | has signed and elivered in the Attikui | d sealed these properties of: | resents t | he day |
| Personally known to r whose name is subscr | | e, pasis of satisfact and acknowle | edged to me that instrument the | at he executed person a | cuted the |



| | QUII CL | AIM DEED | | |
|---|---|--|--|--|
| THIS QUITCLAIM | DEED, Executed this | Day of | | |
| By the following par | ty, hereinafter to as GRAN | | LM DATE ST | r a rato. |
| Name: Whose Address is: | VPG, Inc. (Roderick Prat 36610 N 355th Ave Wickenburg, AZ 85390-2 | 1) | LWIDAILSI | - Z |
| To second party, her | einafter referred to as GRA | NTEE, | | DEC - 7 DENIX. A |
| | VPH LLC (Todd Beal) 36610 N 355th Ave Wickenburg, AZ 85390-2 t the said GRANTOR, for | good considera | | $\begin{array}{ccc} & & & & & & & \\ & & & & & & \\ & & & & &$ |
| remise, release and c which the said GRA | GRANTEE, the receipt want to the said GRANTOR has in and to the follopurtenances thereto in the | ANTEE forever lowing describ | , all the right, ed mining clai | title, and claim m, and |
| MINING CLAIM: | AMC 428311, TM 28; Lo | cated In Section | on 31, Townsl | hip 6N, Range 5W |
| | | EXEMPT | NSFER FEE N From ARS 1 ARS 11-1134 | 11-1133 and 11- |
| and year first above | REOF, The said GRANTO written. Signed, sealed and ick Prat Signature: | delivered in th | | |
| Personally known to whose name is subsc | rick Prat —— me (or proved to me on the ribed to me within instrum | me, e basis of satisf ent and acknow | vledged to me | that he executed the |
| executed the instrum WITNESS my hand | and official seal. | Affiant | Known | Produced ID |

Affiant Known Pr

Produced ID



Signature of Notary

10/2/2015 My Commission Expires:


| THIS QUITCLAIM | DEED, Execute | d this | Day of | | | |
|---|---|--|---|--|---|--------------|
| By the following par | ty, hereinafter to | as GRANTO | | LM DATE ST | ranad. | |
| Name: Whose Address is: | VPG, Inc. (Ro 36610 N 355 th Wickenburg, A | Ave | | MI DATE SI | | 7 |
| To second party, here | einafter referred | to as GRAN | ГЕЕ, | | | 2016 DEC - 7 |
| Name: Whose Address is: | VPH LLC (To 36610 N 355 th Wickenburg, A | Ave | 92 | | | NFC -7 A 9 |
| WITNESSETH, That (\$10.00), paid by the remise, release and qubic which the said GRAI improvements and approvements and approvements. | GRANTEE, the uitclaim unto th NTOR has in an | e receipt when e said GRAN d to the follow | reof is hereby TEE foreverwing describ | y acknowledg , all the right, ed mining clai | ed, does here title, and clai im, and | by im |
| MINING CLAIM: | AMC 428312, T | ГМ 29; Locat | ted In Sectio | on 31, Towns | hip 6N, Ranş | ge 5W |
| | | | EXEMP1 | NSFER FEE N F From ARS ARS 11-1134 | 11-1133 and | |
| IN WITNESS WHEI and year first above value: Roder | | | livered in th | | | day |
| * * | ARIZONA MARICOPA ick Prat | VAVAQ before m | | | | |
| Personally known to whose name is subscisame in his authorize executed the instrument WITNESS my hand. | ribed to me with d capacity, and tent. | in instrument that by his sig | t and acknow | vledged to me | that he execu | ited th |
| WITNESS my hand a | and official scal. | · | AffiantType of II | Known CANADI | Produced AN TU | |
| (SEA L) JEAI Notary | NNE F. MORRIS Public - State of Arizona | | | | | |

| THIS QUITCLA | AIM DEED, Execute | d this | Day of | | | |
|---|--|---|--|---|---|-------------|
| By the following | g party, hereinafter to | as GRANTO | | | 5 70 | |
| Name: Whose Address | VPG, Inc. (Ro is: 36610 N 355 th Wickenburg, A | Ave | | M DATE STAN | | EMA |
| To second party | , hereinafter referred | to as GRAN | ГЕЕ, | | EMX. A | |
| Name: Whose Address | VPH LLC (To is: 36610 N 355th Wickenburg, A | Ave | 92 | | 2016 DEC -7 A 9: 28 PHOENIX, ANIZONA | AND THE |
| (\$10.00), paid by remise, release a which the said C | That the said GRAN the GRANTEE, the und quitclaim unto the GRANTOR has in an and appurtenances the | e receipt when e said GRAN d to the follow | reof is hereby TEE forever, wing described | acknowledged, all the right, title all mining claim, | does hereb e, and clair and | n n |
| MINING CLA | M: AMC 428313, 7 | ГМ 30; Locat | ted In Section | 31, Township | 6N, Rang | e 5W |
| | | | EXEMPT | SFER FEE NEC From ARS 11-1 RS 11-1134 A-6 | 133 and 1 | i 1- |
| and year first ab | HEREOF, The said ove written. Signed, oderick Prat | | livered in the, | | esents the | day |
| Personally know | ARIZONA MARICOPA oderick Prat n to me (or proved to ubscribed to me with | before months before months before months before months before months before months and the before months are the before months and the before months are | e, asis of satisfac | etory evidence) t | to be the p | erson |
| same in his authorized the inst | orized capacity, and rument. | that by his sig | | | | |
| WITNESS my h | | | AffiantType of ID | —, —— | Produced I | D~ |
| (SEAL) | | | | • | | |

| (SEAL) | |
|--------|--|
| | JEANNE F. MORRIS Notary Public - State of Arizona YAMAPAI COUNTY My Comm. Expires Oct. 2, 2018 |

| THIS QUITCLAIM I | DEED, Executed | this | Day of | | | | |
|---|--|--------------------------------------|--|---|---------------------------------|------------------|----------------|
| By the following part | y, hereinafter to | as GRANTC | - | | NAD. | | |
| Name: Whose Address is: | VPG, Inc. (Rod 36610 N 355 th A Wickenburg, A | Ave | | M DATE STA | engry | 20 | 6.3 |
| To second party, here | inafter referred t | o as GRANT | TEE, | | | ZOIL DEC | HAZ |
| Name: Whose Address is: | VPH LLC (Too 36610 N 355 th A Wickenburg, A | Ave | 2 | | HOEWX, ARIZO | DEC -7 A 9: | SIMILITE |
| WITNESSETH, That (\$10.00), paid by the remise, release and que which the said GRAN improvements and ap | GRANTEE, the uitclaim unto the ITOR has in and | receipt wher said GRAN to the follow | eof is hereby TEE forever, ving describe | acknowledged all the right, ti d mining claim | l, does h tle, and ı, and | ereby claim | ar s |
| MINING CLAIM: A | AMC 428314, T | M 31; Locat | ed In Section | ı 31, Townshi | p 6N, R | ange : | 5W |
| | | | EXEMPT | SFER FEE NE From ARS 11 RS 11-1134 A- | -1133 a | | . = |
| IN WITNESS WHER and year first above w Name: Roderi | vritten. Signed, s | | ivered in the | | oresents | the da | аy |
| STATE OF COUNTY OF On 12/1/2016 Appeared Roderi Personally known to a whose name is subscr same in his authorized executed the instrume WITNESS my hand a Signature of Notary | ck Prat me (or proved to ibed to me withi d capacity, and the ent. nd official seal. | n instrument | es, asis of satisfar and acknowl nature on the Affiant | edged to me th | e person Produc | ecuted acted. | d the |
| Notary Public - | F. MORRIS State of Arizona COUNTY | | | | | | |

| THIS QUITCLAIM I | DEED, Executed this | Day of | , | | | |
|--|--|--|---|----------------------------------|-----------------|---------|
| By the following part | y, hereinafter to as GRANT | • | M DATE ST | 'AMP• | | |
| Name: Whose Address is: | VPG, Inc. (Roderick Prat) 36610 N 355 th Ave Wickenburg, AZ 85390-2 | | M DATE ST | | 2016 DEC | |
| To second party, here | inafter referred to as GRAI | NTEE, | | X. A | DEC - 7 | |
| Name: Whose Address is: | VPH LLC (Todd Beal) 36610 N 355th Ave Wickenburg, AZ 85390-2 | 092 | | HOEHIX, ARIZONA | A 9:27 | |
| (\$10.00), paid by the remise, release and que which the said GRAN | the said GRANTOR, for g GRANTEE, the receipt wh pitclaim unto the said GRA TOR has in and to the follow purtenances thereto in the C | ereof is hereby NTEE forever, owing describe | acknowledge , all the right, a d mining clain | ed, does title, and m, and | herel d clai | oy m |
| MINING CLAIM: A | MC 428315, TM 32; Loc | ated In Sectio | n 31, Townsh | ip 6N, | Rang | e 5W |
| | | EXEMPT | ISFER FEE N From ARS 1 RS 11-1134 A | 1-1133 | | |
| | EOF, The said GRANTOR | | d sealed these | presen | ts the | day |
| | ritten. Signed, sealed and ock Prat Signature:_ | | presence of: | | | |



| THIS QUITCLAIM I | DEED, Execute | d this | Day of | | | | |
|---|--|--|--------------------------------------|---|---|----------------|---------|
| By the following part | y, hereinafter to | as GRANTC | • |) T | | | |
| Name: Whose Address is: | VPG, Inc. (Ro 36610 N 355 th Wickenburg, A | Ave | | BLM DATE | · | 201b I | E |
| To second party, here | inafter referred | to as GRANT | TEE, | | \\\\\\\\\\\\\\\\\\\\\\\\\\\\\\\\\\\\\\ | DEC - 7 | (A) |
| Name: Whose Address is: | VPH LLC (To 36610 N 355 th Wickenburg, A | Ave | 2 | | PHOERIX, ANIZONA | 7 A 9:2 | WEST 18 |
| WITNESSETH, That (\$10.00), paid by the remise, release and que which the said GRAN improvements and approvements and approvements. | GRANTEE, the uitclaim unto th UTOR has in and | e receipt where e said GRAN' d to the follow | eof is here FEE forevoling descri | by acknowler, all the right bed mining | ledged, does h ght, title, and claim, and | ereby claim | ars |
| MINING CLAIM: A | MC 428316, T | ΓM 33; Locat | ed In Sect | ion 31, Tov | wnship 6N, R | ange : | 5W |
| | | | EXEMP | | EE NECESSA RS 11-1133 a 134 A-6 | | - |
| IN WITNESS WHER and year first above w Name: Roderi | | | ivered in t | | | the da | ıy |
| STATE OF COUNTY OF On 12/1/2016 Appeared Roderi Personally known to r whose name is subscr same in his authorized executed the instrume WITNESS my hand a Signature of Notary (SEAL) | ck Prat ne (or proved to ibed to me with a capacity, and to the capacity of t | in instrument that by his sign | sis of satis | wledged to the instrume Known | me that he exent the person | ecuted, acted, | d the |
| | | | | | | | |

JEANNE F. MORRIS
Notary Public - State of Arizona
YAVAPAI COUNTY
My Comm. Expires Oct. 2, 2018

| THIS | OUITCL | AIM DEED | . Executed | this |
|-------|---------------|----------|------------|------|
| 11110 | QUITCL | AIM DEED | . Executeu | шцѕ |

Day of

By the following party, hereinafter to as GRANTOR,

BLM DATE STAMP:

Name:

VPG, Inc. (Roderick Prat)

Whose Address is:

36610 N 355th Ave

Wickenburg, AZ 85390-2092

To second party, hereinafter referred to as GRANTEE,

Name:

VPH LLC (Todd Beal)

Whose Address is:

36610 N 355th Ave

Wickenburg, AZ 85390-2092

RECEIVED

LM AZ STATE OFFICE

2016 DEC -1 A 9: 27

WITNESSETH, That the said GRANTOR, for good consideration and the sum of Ten Dollars (\$10.00), paid by the GRANTEE, the receipt whereof is hereby acknowledged, does hereby remise, release and quitclaim unto the said GRANTEE forever, all the right, title, and claim which the said GRANTOR has in and to the following described mining claim, and improvements and appurtenances thereto in the County of: **Maricopa**, State of: **Arizona**, to wit:

MINING CLAIM: AMC 428317, TM 36; Located In Section 31, Township 6N, Range 5W and Section 36, Township 6N, Range 6W

NO TRANSFER FEE NECESSARY **EXEMPT From ARS 11-1133 and 11-1137 by ARS 11-1134 A-6**

IN WITNESS WHEREOF, The said GRANTOR has signed and sealed these presents the day and year first above written. Signed, sealed and delivered in the presence of:

Name:

Roderick Prat

Signature: Att Each

STATE OF COUNTY OF

ARIZONA

MARICOPA

1AGAVA)

On 12/6/2016

before me,

Appeared

Roderick Prat

Personally known to me (or proved to me on the basis of satisfactory evidence) to be the person whose name is subscribed to me within instrument and acknowledged to me that he executed the same in his authorized capacity, and that by his signature on the instrument the person acted, executed the instrument.

WITNESS my hand and official seal.

LavneFMAN

Affiant___Known_

Produced ID '

Signature of Notary

Type of ID CAMADIAN

T.I

JEANNE F. MORRIS
Notary Public - State of Arizona
YAVAPAI COUNTY
My Comm. Expires Oct. 2, 2018


My Commission Expires:

10/2/2018

| | QUII CLA | IMI DEED | | | | |
|--|--|--|--|---------------------------------|--------------------|---------|
| THIS QUITCLAIM I | DEED, Executed this | Day of | | | | |
| By the following part | y, hereinafter to as GRANTO | • | M DATE ST | AMD. | | |
| Name: Whose Address is: | VPG, Inc. (Roderick Prat) 36610 N 355 th Ave Wickenburg, AZ 85390-20 | | WIDATE ST | | 2016 DEC | |
| To second party, here | inafter referred to as GRAN | TEE, | | 2< | 1 | 0)E |
| Name: Whose Address is: | VPH LLC (Todd Beal) 36610 N 355 th Ave Wickenburg, AZ 85390-20 | 92 | | HOENIX, ARIZONA | A 9:27 | FFIG |
| (\$10.00), paid by the remise, release and que which the said GRAN | the said GRANTOR, for go GRANTEE, the receipt whe uitclaim unto the said GRANTOR has in and to the followpurtenances thereto in the Computer of the computer o | reof is hereby ITEE forever, wing describe | acknowledge all the right, d mining clai | ed, does title, an m, and | s hereb d clair | oy m |
| | AMC 428318, TM 37; Loca nship 6N, Range 6W | ted In Section | n 31, Townsh | ip 6N, | Rang | ge 5W |
| | | EXEMPT | SFER FEE N From ARS 1 RS 11-1134 A | 1-1133 | | |
| and year first above v | REOF, The said GRANTOR written. Signed, sealed and decick Prat Signature: | | | presen | its the | day |
| Personally known to a whose name is subscr | me (or proved to me on the bribed to me within instrumen d capacity, and that by his significant. | e, pasis of satisfa t and acknowl | ledged to me to instrument the Known | that he ne person | execu | ted th |

JEANNE F. MORRIS
Notary Public - State of Arizona
YAMAPAI COUNITY
My Comm. Expires Oct. 2, 2018


| | ν, | | LDLLD | | | |
|---|--|---|--|--|-------------------------------------|-------------------|
| THIS QUITCLAIM | DEED, Executed | this I | Day of | | | |
| By the following par | ty, hereinafter to a | as GRANTOF | • | LM DATE ST | гамр. | |
| Name: Whose Address is: | VPG, Inc. (Rod 36610 N 355 th A Wickenburg, AZ | ve | | LW DATE ST | | 2016 2016 |
| To second party, her | einafter referred to | o as GRANTI | EE, | | | AZ STA |
| Name: Whose Address is: | VPH LLC (Tod 36610 N 355th A Wickenburg, AZ | ve Z 85390-2092 | | | PHOENIX, ARIZONA | A 42 |
| WITNESSETH, That (\$10.00), paid by the remise, release and qubich the said GRAI improvements and approvements and approvements and approvements. | GRANTEE, the putter that the open control of t | receipt where said GRANT to the followi | of is hereb EE foreve ng describ | y acknowledg r, all the right, sed mining clai | ed, does h title, and im, and | ereby claim |
| MINING CLAIM: 6N, Range 6W | AMC 428319, TN | M 39 as Amei | ıded; Loc | eated In Section | on 36, Tov | wnship |
| | | | EXEMP | NSFER FEE N F From ARS 1 ARS 11-1134 | 11-1133 a | |
| IN WITNESS WHE and year first above Name: Roder | written. Signed, se | RANTOR hat lead and deli- | s signed a vered in th | nd sealed these presence of: | e presents | the day |
| STATE OF COUNTY OF On Appeared Roder Personally known to whose name is subsc same in his authorize executed the instrum WIINESS my hand | me (or proved to ribed to me within d capacity, and the ent. | n instrument a at by his signa | is of satist nd acknov ature on th | vledged to me ne instrument t | that he ex he person | ecuted the acted, |
| Signature of Notary | rowy \ | | Affiant Type of II | Known_ | Produc | red ID |



| THIS QUITCLAIM | DEED, Executed this | Day of | | | |
|---------------------------------|--|--|--------------------------|------------------|--------------------------------|
| By the following par | ty, hereinafter to as GRANT | | | | |
| | | BL | M DATE STA | MP: | |
| Name: | VPG, Inc. (Roderick Prat) | | | | |
| Whose Address is: | 36610 N 355 th Ave | | | | &) |
| // 11000 1 1 441 000 10. | Wickenburg, AZ 85390-20 | 102 | | 7 | |
| | Wickenburg, AZ 85590-20 | 192 | | | مند |
| m 1 . 1 | | | | AHDENIX, ARIZONA | AZ S |
| To second party, here | einafter referred to as GRAN | TEE, | • | >< | |
| | | | | • | <u> </u> |
| Name: | VPH LLC (Todd Beal) | | | 3 | _ |
| Whose Address is: | 36610 N 355th Ave | | | 7 | P JJ |
| ., | Wickenburg, AZ 85390-20 | 192 | | 9 | ب ب |
| | Wickenburg, AZ 65570-20 | 94 | | Ď | /ED E_FF10! A % 2 |
| MATERIAL TO | · · · · · · · · · · · · · · · · · · · | | | 0.00 20 1 | |
| | t the said GRANTOR, for go | | | | |
| | EE, the receipt whereof is he | | | | |
| quitclaim unto the sa | id GRANTEE forever, all th | e right, title, | and claim which | ch the said GF | RANTOR has in |
| | described mining claim, and | | | | |
| of: Maricopa, State | | | | | , |
| or man roops, state | or relations, to wit. | | | | |
| MINING CLAIM: A Range 6W | AMC 428320, TM 40; Loca | ated In Section | on 35 and Sect | tion 36, Town | ıship 6N, |
| O | | | | | |
| • | | NO TRAN | SFER FEE NE | FCESSARY | |
| | | | | | 1-1137 by ARS |
| | | | | .1-1133 and 1 | 1-113 / by A.Ko |
| | | 11-1134 A | '-0 | | |
| first above written. S | REOF, The said GRANTOR igned, sealed and delivered ick Prat Signature: | has signed and in the presence that the presence the control of th | nd sealed these e of: | presents the c | day and year |
| | | | | | |
| STATE OF | ARIZONA | · ^ : | | | |
| COUNTY OF | MARICOPA | 1-4-1 | | | |
| On 12/4/2 | | 10 | | | |
| • • • | | ic, | | | |
| * * | ick Prat | | | | |
| | me (or proved to me on the | | | | |
| name is subscribed to | me within instrument and a | icknowledged | to me that he | executed the | same in his |
| authorized capacity, a | and that by his signature on t | the instrument | t the person act | ted, executed | the instrument. |
| WITNESS my hand a | | | . | | |
| Lanet W | L. Ville | Affiant | Known | Produced ID | |
| | | | | | , |
| Signature of Notary | | Type of ID | CAHADIV | HW TIO | |
| | NNE F. MORRIS | | | | |

| | • | | | | | |
|--|--|--|---|--|----------------------------|-------------|
| THIS QUITCLAIM | DEED, Executed this | Day of | | | | |
| By the following par | ty, hereinafter to as GRANT | | | | | |
| | | BI | LM DATE ST | ГАМР: | • | £ 19.5 |
| Name: | VPG, Inc. (Roderick Prat) | | | and a | 2016 | () [] |
| Whose Address is: | 36610 N 355th Ave | | | さ | | |
| | Wickenburg, AZ 85390-20 | 92 | | <u> </u> | J - 030 | A. S |
| To second party, here | einafter referred to as GRAN | ITEE, | | HOENIX, ARIZONA | | STATEOFFICE |
| Manage | UDILLI C (T. 11 D. 1) | | | 17 | \triangleright | Ċ |
| Name: | VPH LLC (Todd Beal) | | | | ؿ | -14 |
| Whose Address is: | 36610 N 355 th Ave | | | D | 2 | ြ |
| | Wickenburg, AZ 85390-20 | 192 | | | | , • , |
| (\$10.00), paid by the remise, release and q which the said GRAI improvements and approvements and approvements. | t the said GRANTOR, for go GRANTEE, the receipt who uitclaim unto the said GRAN NTOR has in and to the follo opurtenances thereto in the C | ereof is hereby NTEE forever wing describe ounty of: Ma | y acknowledg , all the right, ed mining cla pricopa, State | ed, does he title, and o im, and of: Arizor | ereby claim na, to v | vit: |
| 6N, Range 6W | AMC 428321, TM 42; Loca | ited in Section | on 30 and Sec | x10n 35, 1 | ownsn | пр |
| | ÷ | EXEMPT | NSFER FEE N From ARS ARS 11-1134 | 11-1133 aı | | |
| and year first above v | REOF, The said GRANTOR written. Signed, sealed and drick Prat Signature:_ | | | | the day | 7 |
| STATE OF COUNTY OF | ARIZONA MARICOPA | | | | | |
| On 12/6/2011 | | ne, | | | | |
| * * | ick Prat | | | | | |
| | me (or proved to me on the l | | | | | |
| whose name is subscr | ribed to me within instrumer | it and acknow | ledged to me | that he exe | cuted | the |
| same in his authorize | d capacity, and that by his si | gnature on th | e instrument t | he person | acted, | |
| executed the instrume | ent. | | | - | - | |
| WITNESS my hand a | and official seal. | | | | | |
| Jame For | ow/ | Affiant | Known | Produce | d ID > | |

Type of ID CAMBIAN



Signature of Notary


THIS QUITCLAIM DEED, Executed this Day of By the following party, hereinafter to as GRANTOR. **BLM DATE STAMP:** Name: VPG, Inc. (Roderick Prat) Whose Address is: 36610 N 355th Ave Wickenburg, AZ 85390-2092 To second party, hereinafter referred to as GRANTEE. Name: VPH LLC (Todd Beal) Whose Address is: 36610 N 355th Ave Wickenburg, AZ 85390-2092 WITNESSETH, That the said GRANTOR, for good consideration and the sum of Ten Dollars (\$10.00), paid by the GRANTEE, the receipt whereof is hereby acknowledged, does hereby remise, release and quitclaim unto the said GRANTEE forever, all the right, title, and claim which the said GRANTOR has in and to the following described mining claim, and improvements and appurtenances thereto in the County of: Maricopa, State of: Arizona, to wit: MINING CLAIM: AMC 428322, TM 43; Located In Section 36 and Section 35, Township 6N. Range 6W NO TRANSFER FEE NECESSARY EXEMPT From ARS 11-1133 and 11-1137 by ARS 11-1134 A-6 IN WITNESS WHEREOF, The said GRANTOR has signed and sealed these presents the day and year first above written. Signed, sealed and delivered in the presence of: Name: Roderick Prat Signature: STATE OF ARIZONA VAVARAI **COUNTY OF MARICOPA** 12/6/2016 On before me. Appeared Roderick Prat Personally known to me (or proved to me on the basis of satisfactory evidence) to be the person whose name is subscribed to me within instrument and acknowledged to me that he executed the same in his authorized capacity, and that by his signature on the instrument the person acted, executed the instrument. WITNESS my hand and official seal.

Affiant

Known

Type of ID CPHADIAN

Produced ID




antern

Signature of Notary


| THIS QUITCLAIM | DEED, Execute | ed this | Day of | | | | |
|---|---|----------------------------------|---------------------------------|------------------------------------|------------------|------------------|--------------------|
| By the following par | ty, hereinafter t | o as GRANTO | OR, | | | | |
| | | | BL | M DATE S | TAMP: | | |
| Name: | VPG, Inc. (Re | oderick Prat) | | | | | |
| Whose Address is: | 36610 N 355t | , | | | | ~ | ្ឋា |
| ., | | AZ 85390-20 | 92 | | 工 | 2016 | |
| | wickenburg, | AZ, 05570-20 | 72 | | أيزا | \subseteq | |
| To good norty hor | oinatan nafama | des os CDANI | ree | | articus armos | | 17 |
| To second party, her | emaner referred | i to as GRAIN | IEE, | | PHOENIX, ARIZONA | DEC -7 | AZ STATE OFFIC |
| Managara | UDILLI O (T | 110 1 | | | \geq | | |
| Name: | VPH LLC (T | | | | Ĩ | \triangleright | - (11)6 - (15)8 |
| Whose Address is: | 36610 N 355 ^t | ^h Ave | | | <u></u> | ÷ | 71 |
| | Wickenburg, | AZ 85390-209 | 92 | | \$ | κ, | 3 |
| | | | | | _ | | rm |
| WITNESSETH, Tha | it the said GRA | NTOR, for go | od considerat | ion and the | sum of To | en Dol | lars |
| (\$10.00), paid by the | GRANTEE, th | e receint whe | reof is hereby | acknowled | red does | hereh | v |
| remise, release and o | witclaim unto tl | he said GD AN | TEE forever | all the right | titla on | d alair | <i>y</i> |
| | | | | | | u Clain | 11 |
| which the said GRA | | | | | | | |
| improvements and a | ppurtenances th | ereto in the Co | ounty of: Ma | ricopa, State | e of: Ariz | ona, t | o wii |
| MINING CLAIM: 6N, Range 6W | AMC 428323, | TM 44; Loca | ted In Sectio | n 25 and Se | ction 26, | Town | ship |
| | | | EXEMPT | SFER FEE From ARS RS 11-1134 | 11-1133 | | 1- |
| IN WITNESS WHE and year first above Name: Roder | REOF, The said written. Signed, rick Prat | GRANTOR Sealed and de Signature: | has signed an livered in the | d sealed the presence of | se presen | ts the o | lay |
| | 1 DIGON 1 | | | | | | |
| STATE OF | ARIZONA | 101100 | A, | | | | |
| COUNTY OF | MARICOPA | 14406 | - , , | | | | |
| On 12/6/20 | 16 | before m | e, | | | | |
| Appeared Roder | rick Prat | | | | | | |
| Personally known to | me (or proved t | to me on the b | asis of satisfa | ctory evider | nce) to be | the ne | rson |
| whose name is subsc | ribed to me with | hin instrument | and acknow | ledged to me | that he | vecut | ad th |
| same in his authorize | d conscity and | that by his sic | moture on the | ingture out | that ne (| zaccuu | 50 U.I 3 |
| same in his authorize | a capacity, and | mat by ms sig | mature on the | mstrument | me perso | n acte | 1, |
| executed the instrum | | • | | | | | |
| WITNESS my hand | and official seal | . | | | | | |
| Jamety | /000 | | Affiant | Known | | iced II |) |
| Signature of Notary | | | Type of ID | CAMADI | AH I | 4,5 | |
| * | | | - - | | | | _ |
| (SEAL) | | | | | | | |
| ` ' | NNE F. MORRI | 9 | | | | | |
| | Public - State of Arizon | - 1 | | | | | |
| | YAVAPA! COUNTY mm. Expires Oct. 2, 201 | | | | | | |

| | _ | | |
|-------------------------|---|--------------------------|--|
| THIS QUITCLAIM | DEED, Executed this | Day of | |
| By the following part | ty, hereinafter to as GRANTO | | |
| Nome | VDC Inc. (Dadamal Duct) | BLM DA | TE STAMP: |
| Name: Whose Address is: | VPG, Inc. (Roderick Prat) 36610 N 355th Ave | | |
| whose Address is. | Wickenburg, AZ 85390-20 | 92 | 2016 |
| | Wickenburg, AZ 63370-20 | <i>)</i> | |
| To second party, here | einafter referred to as GRAN | TEE, | LM AZ STATE OFFIC 2016 DEC - T A 9: 2 -HOENIX. ARIZONA |
| | | , | |
| Name: | VPH LLC (Todd Beal) | | |
| Whose Address is: | 36610 N 355 th Ave | | |
| V | Wickenburg, AZ 85390-20 | 92 | OFFIC A 9: 2, IZONA |
| | | | 3 _ m |
| | t the said GRANTOR, for go | | |
| | GRANTEE, the receipt whe | | |
| | uitclaim unto the said GRAN | | |
| | NTOR has in and to the follo | | |
| improvements and ap | purtenances thereto in the C | ounty of: Maricopa, | State of: Arizona, to wit: |
| A CINITALO OI ATA | A B # C 40000 4 FB # 4 # 1 | . IT C 4 05 05 | 1 1 |
| WIINING CLAIM: | AMC 428324, TM 45; Loca | ted in Section 25, 1 | ownsnip on, Range ow |
| | | NO TRANSFER | FEE NECESSARY |
| • | | | ARS 11-1133 and 11- |
| | | 1137 by ARS 11- | |
| | | 1157 by 71R5 11- | 115471-0 |
| IN WITNESS WHE | REOF, The said GRANTOR | has signed and seale | d these presents the day |
| | written. Signed, sealed and de | | |
| | ick Prat Signature: | | |
| | | | |
| STATE OF | ARIZONA | <u>. (</u> | |
| COUNTY OF | ARIZONA MARICOPA | 7-1 | |
| On 12/6/201 | before m | ne, | |
| Appeared Roder | ick Prat | | |
| Personally known to | me (or proved to me on the b | oasis of satisfactory e | evidence) to be the person |
| whose name is subsc | ribed to me within instrumen | t and acknowledged | to me that he executed the |
| | d capacity, and that by his si | gnature on the instru | ment the person acted, |
| executed the instrum | | | |
| WITNESS my hand | | | , |
| | non | AffiantKno | |
| Signature of Notary | | Type of ID $\triangle R$ | a.t haidan |



10/2/2018 My Commission Expires:

| | QUIT | CLAIM DEED | | |
|---|--|-------------------------------------|------------------------------------|--|
| THIS QUITCLAIM | DEED, Executed this | Day of | | |
| By the following par | ty, hereinafter to as GR | • | | r a 8.4m. |
| Name: Whose Address is: | VPG, Inc. (Roderick) 36610 N 355th Ave Wickenburg, AZ 8539 | Prat) | LM DATE ST | |
| To second party, her | einafter referred to as G | RANTEE, | | JOEN JOB DEC TW AZ |
| | VPH LLC (Todd Bea 36610 N 355th Ave Wickenburg, AZ 8539 t the said GRANTOR, the GRANTEE, the receip | 90-2092 For good considerate | | STATE OFFICE OFF |
| remise, release and q which the said GRA | uitclaim unto the said C NTOR has in and to the opurtenances thereto in | GRANTEE forever, following describe | , all the right, ed mining clai | title, and claim im, and |
| MINING CLAIM: 6N, Range 6W | AMC 428325, TM 46; | Located In Sectio | n 25 and Sec | tion 26, Township |
| | | EXEMPT | | NECESSARY 11-1133 and 11- A-6 |
| and year first above | REOF, The said GRAN written. Signed, sealed a ick Prat Signatu | nd delivered in the | | |
| Personally known to whose name is subsc | William I | ument and acknow | ledged to me | that he executed the |
| executed the instrume WITNESS my hand a | ent. and official seal. | | | , |
| Signature of Notary | 13 | Affiant Type of ID | Known CAMAD | Produced ID |



| THIS QUITCLAIM I | DEED, Executed this | Day of | |
|--|---|---|---|
| By the following part | y, hereinafter to as GRANT | | |
| | | BLM DATE | STAMP: |
| Name: | VPG, Inc. (Roderick Prat) | | |
| Whose Address is: | 36610 N 355th Ave | | 7 20 5 |
| | Wickenburg, AZ 85390-20 | 192 | |
| | C. | | DEC - T DENIX, A |
| To second party, here | inafter referred to as GRAN | TEE. | |
| | | , | |
| Name: | VPH LLC (Todd Beal) | | N 212 > □ |
| Whose Address is: | 36610 N 355th Ave | | <u> </u> |
| whose Address is. | | 900 | 7 2 |
| | Wickenburg, AZ 85390-20 | 92 | o 11 |
| (\$10.00), paid by the remise, release and que which the said GRAN | the said GRANTOR, for go GRANTEE, the receipt whe atclaim unto the said GRANTOR has in and to the follopurtenances thereto in the C | ereof is hereby acknowle NTEE forever, all the right wing described mining of | dged, does hereby ht, title, and claim claim, and |
| MINING CLAIM: A | AMC 428326, TM 47; Loca | ted In Section 26, Tow | nship 6N, Range 6W |
| | | 310 000 13100000 0000 | |
| | | NO TRANSFER FEI | |
| | | EXEMPT From AR | |
| | | 1137 by ARS 11-113 | 4 A-6 |
| and year first above w | EOF, The said GRANTOR vritten. Signed, sealed and deck Prat Signature: | elivered in the presence | ese presents the day of: |
| STATE OF | ADIZONIA | | |
| | ARIZONA | >(->) | |
| COUNTY OF | WINDGCOLA V | | |
| On 12/10/12011 | | ie, | |
| Appeared Roderi | | | |
| Personally known to r | ne (or proved to me on the b | pasis of satisfactory evide | ence) to be the person |
| whose name is subscr | ibed to me within instrumen | t and acknowledged to n | ne that he executed the |
| same in his authorized | l capacity, and that by his sig | gnature on the instrumen | it the person acted, |
| executed the instrume | nt. | | - |
| WITNESS my hand a | nd official seal. | | |
| fame From | | Affiant Known | Produced ID |
| Signature of Notary | | Type of ID CAME | |
| Notary Pub | E F. MORRIS fic - State of Arizona IPAI COUNTY Expires Oct. 2, 2018 | | |

| THIS QUITCLAIM I | DEED, Executed | l this | Day of | | |
|---|--|--------------------------------------|---------------------------------|--|--|
| By the following part | y, hereinafter to | as GRANTC | • | M BATE ST | A NATO. |
| Name: Whose Address is: | VPG, Inc. (Roc 36610 N 355th Wickenburg, A | Ave | | M DATE STA | (a) |
| To second party, here | inafter referred | to as GRANT | TEE, | | ZOIL DEC |
| Name: Whose Address is: WITNESSETH, That (\$10.00), paid by the | | Ave Z 85390-209 TOR, for goo | od considerati | | |
| remise, release and que which the said GRAN improvements and ap | uitclaim unto the TOR has in and | said GRAN to the follow | TEE forever, ving described | all the right, ti I mining clain | itle, and claim |
| MINING CLAIM: A 26, Township 6N, Ra | | M 48 as Am | ended; Locat | ed In Section | 25 and Section |
| | | | EXEMPT | SFER FEE NE From ARS 11 RS 11-1134 A | l-1133 and 11- |
| IN WITNESS WHER and year first above w Name: Roderi | vritten. Signed, s | GRANTOR healed and del Signature: | as signed and ivered in the | l sealed these presence of: | presents the day |
| STATE OF COUNTY OF On Valley Or Appeared Roderi Personally known to r whose name is subscrisame in his authorized executed the instrume WITNESS my hand a Signature of Notary | ck Prat me (or proved to ibed to me within tapacity, and that. nd official seal. | n instrument | sis of satisfac and acknowle | edged to me th | nat he executed the person acted, Produced ID |
| (SEAL) | | | | | |

JEANNE F. MORRIS
Notary Public - State of Arizona
YAVAPAI COUNTY
My Comm. Expires Oct. 2, 2018

| THIS QUITCLAIM DEED, Executed this | Day of |
|--|--------|
| By the following party, hereinafter to as GRANTO | OR |

By the following party, hereinafter to as GRANTOR,

BLM DATE STAMP:

Name: VPG, Inc. (Roderick Prat)
Whose Address is: 36610 N 355th Ave

36610 N 355th Ave Wickenburg, AZ 85390-2092

wickenburg, AZ 83390-2092

To second party, hereinafter referred to as GRANTEE,

Name:

Whose Address is:

VPH LLC (Todd Beal) 36610 N 355th Ave

Wickenburg, AZ 85390-2092

RECEIVED
LM AZ STATE OFFICE
2016 DEC - 1 A 9: 26

WITNESSETH, That the said GRANTOR, for good consideration and the sum of Ten Dollars (\$10.00), paid by the GRANTEE, the receipt whereof is hereby acknowledged, does hereby remise, release and quitclaim unto the said GRANTEE forever, all the right, title, and claim which the said GRANTOR has in and to the following described mining claim, and improvements and appurtenances thereto in the County of: Maricopa, State of: Arizona, to wit:

MINING CLAIM: AMC 428328, TM 49 as Amended; Located In Section 25 and Section 26, Township 6N, Range 6W

NO TRANSFER FEE NECESSARY EXEMPT From ARS 11-1133 and 11-1137 by ARS 11-1134 A-6

IN WITNESS WHEREOF, The said GRANTOR has signed and sealed these presents the day and year first above written. Signed, sealed and delivered in the presence of:

Name:

Roderick Prat

Signature: - Hillard

STATE OF COUNTY OF

ARIZONA MARICOPA

VANABAI

On 12/16/2016

before me,

Appeared

Roderick Prat

Personally known to me (or proved to me on the basis of satisfactory evidence) to be the person whose name is subscribed to me within instrument and acknowledged to me that he executed the same in his authorized capacity, and that by his signature on the instrument the person acted, executed the instrument.

WITNESS my hand and official seal.

Jeone Francis

.

Affiant Known
Type of ID CANADIAN

Produced ID

Signature of Notary

(Shararo of Hotal)

(SFAL)

JEANNE F. MORRIS
Notary Public - State of Arizona
YAVAPAI COUNTY
My Comm. Expires Oct. 2, 2018

| THIS QUITCLAIM | DEED, Executed | d this | Day of | | | |
|---|--|---|--|---|--------------------------------------|-----------------|
| By the following par | ty, hereinafter to | as GRANTO | • | | L T C D | |
| Name: Whose Address is: | VPG, Inc. (Roc 36610 N 355th Wickenburg, A | Ave | | BLM DATE STA | MP∂HOENIX. ARIZONA | -2016 DEC -7 |
| To second party, here | einafter referred | to as GRANT | гее, | | í. ARI | · 一 元 |
| Name: Whose Address is: | VPH LLC (Too 36610 N 355th Wickenburg, A | Ave |)2 | | ZONA | -7 A 9:26 |
| WITNESSETH, Tha (\$10.00), paid by the remise, release and q which the said GRAI improvements and approvements and approvements and approvements. | GRANTEE, the uitclaim unto the NTOR has in and | receipt where said GRAN l to the follow | eof is here TEE forevolving descri | by acknowledged er, all the right, ti bed mining claim | l, does her tle, and cl n, and | reby laim |
| MINING CLAIM: 6N, Range 6W | AMC 428329, T | M 50 as Amo | ended; Lo | cated In Section | 25, Town | nship |
| | | | EXEMP | NSFER FEE NE T From ARS 11 ARS 11-1134 A- | -1133 and | |
| IN WITNESS WHER and year first above v Name: Roder | written. Signed, s | GRANTOR healed and del Signature: | nas signed a livered in t | and sealed these phe presence of: | oresents th | ne day |
| STATE OF COUNTY OF On Dal Ulzor Appeared Roder. Personally known to whose name is subscreame in his authorize executed the instrume WITNESS my hand a Signature of Notary | ick Prat me (or proved to ribed to me withi d capacity, and th ent. und official seal. | n instrument | e, asis of satis and ackno nature on t Affiant_ | wledged to me th | at he exect person ac Produced | cuted the cted, |
| YAV | NE F. MORRIS Olic - State of Arizona APAI COUNTY Expires Oct. 2, 2018 | 12018 | | | | |

| THIS QUITCLAIM | DEED, Execute | d this | Day of | | | | |
|--|---|--|--|---|---|---------------------------|-----------------|
| By the following part | ty, hereinafter to | as GRANT(| OR, | | | | |
| | | | BI | LM DATE ST | TAMP: | | |
| Name: | VPG, Inc. (Ro | , | | | | | 6/ 3 |
| Whose Address is: | 36610 N 355 th | | | | <u> </u> | 710Z | Z X |
| | Wickenburg, A | AZ 85390-209 | 92 | | e E | _ | AZ |
| · · · · · · · · · · · · · · · · · · · | | | | | <u> </u> | C | S |
| To second party, here | einafter referred | to as GRAN | ΓEE, | | PHOENIX. ARIZONA | JEC - 7 | STATE OFFICE |
| Names | VDIII C | 115 1 | | | AR | | الرابا |
| Name: Whose Address is: | VPH LLC (To | | | | 171 | D | 유 |
| whose Address is: | 36610 N 355 th | | | | 2 | <u>۾</u> | 프 |
| | Wickenburg, A | 1Z 85390-209 |) 2 | | \triangleright | 2ь | |
| (\$10.00), paid by the remise, release and question which the said GRAN improvements and ap MINING CLAIM: A 6N, Range 6W | uitclaim unto the NTOR has in and purtenances the | e said GRAN d to the follow reto in the Co | TEE forever, ving describe ounty of: Ma ended; Loca NO TRAN EXEMPT | , all the right, ed mining clai ricopa, State | title, and im, and of: Arizo on 25, To IECESSA 11-1133 a | claim ona, to wnshi | ı viti ip |
| IN WITNESS WHER and year first above w Name: Roderi | vritten. Signed, s | GRANTOR I sealed and de Signature: | nas signed an livered in the | d sealed these presence of: | e presents | the d | ay |
| STATE OF COUNTY OF On A LOOK Appeared Roderi Personally known to r whose name is subscrisame in his authorized executed the instrume WITNESS my hand a | ck Prat me (or proved to ibed to me withi capacity, and th nt. nd official seal. | in instrument | e, asis of satisfa and acknow | ledged to me | that he ex | ecuted acted | d the |
| Signature of Notary | | | Type of ID | , | | 0 | |

My Commission Expires: 10/2/2018

JEANNE F. MORRIS
Notary Public - State of Arizona
YAVAPAI COUNTY
My Comm. Expires Oct. 2, 2018

Name: G, Inc. (Roderick Prat) 10 N 355th Ave Whose Address is: ickenburg, AZ 85390-2092

To second party, hereinafter referred to as GRANTEE,

Name:

VPH LLC (Todd Beal)

Whose Address is:

36610 N 355th Ave

Wickenburg, AZ 85390-2092

WITNESSETH, That the said GRANTOR, for good consideration and the sum of Ten Dollars (\$10.00), paid by the GRANTEE, the receipt whereof is hereby acknowledged, does hereby remise, release and quitclaim unto the said GRANTEE forever, all the right, title, and claim which the said GRANTOR has in and to the following described mining claim, and improvements and appurtenances thereto in the County of: Maricopa, State of: Arizona, to wit:

MINING CLAIM: AMC 428331, TM 52; Located In Section 31 and Section 30, Township 6N, Range 5W

> NO TRANSFER FEE NECESSARY EXEMPT From ARS 11-1133 and 11-

| | 1137 by ARS 11-1134 A-0 |
|--|---|
| IN WITNESS WHEREOF, The said GRAN and year first above written. Signed, sealed Name: Roderick Prat Signat | |
| On Allizott bet Appeared Roderick Prat Personally known to me (or proved to me or whose name is subscribed to me within instr | fore me, the basis of satisfactory evidence) to be the person rument and acknowledged to me that he executed the his signature on the instrument the person acted, |
| executed the instrument. | ms signature on the instrument the person acted, |
| WITNESS my hand and official seal. | |
| LuneFrance | Affiant Known Produced ID \rightarrow |
| Signature of Notary | Type of ID CARADIAN T.D |
| JEANNE F. MORRIS Notary Public - State of Arizona YAVAPAI COUNTY My Comm. Expires Oct. 2, 2018 My Commission Expires: 10222018 | ZIIIN DEC - 7 A OPHOENIX. ARIZO |

| THIS QUITCLAIM | DEED, Executed this | Day of | | | |
|--|---|--|--|---------------------------------|------------------------------|
| By the following part | y, hereinafter to as G | RANTOR, | | • | |
| Name: Whose Address is: | VPG, Inc. (Roderick 36610 N 355 th Ave Wickenburg, AZ 855 | ŕ | BLM DATE STA | | 201 . |
| To second party, here | • | | | TOE NIX | DEC - |
| Name: Whose Address is: WITNESSETH, That (\$10.00), paid by the remise, release and qu which the said GRAN improvements and ap | GRANTEE, the recei uitclaim unto the said TOR has in and to the | for good consider the property of the property | beby acknowledged ver, all the right, tit ribed mining claim | l, does her tle, and cl | Pollars Pollars reby laim |
| MINING CLAIM: A 6N, Range 5W | MC 428332, TM 53 | ; Located In Sec | ction 30 and Section | on 31, To | wnship |
| | · | EXEM | ANSFER FEE NE PT From ARS 11- y ARS 11-1134 A- | -1133 and | |
| IN WITNESS WHER and year first above w Name: Roderic | ritten. Signed, sealed | and delivered in | and sealed these per the presence of: | resents th | ne day |
| COUNTY OF On Da Cambo Appeared Roderic Personally known to n whose name is subscri same in his authorized executed the instrument WITNESS my hand ar Signature of Notary | be be seek Prat ne (or proved to me or bed to me within instructional capacity, and that by at. ad official seal. | n the basis of sati rument and acknown his signature on Affiant | owledged to me that | at he exect person act Produced | cuted the cted, |
| JEANNE F Notary Public - YAMAPAI My Comm. Expir | COUNTY I | | | | |

United States Department of the Interior Bureau of Land Management

Receipt

DIV OF LANDS, MINRLS & ENERGY ONE N CENTRAL AVE PHOENIX, AZ 85004 -4427 Phone: 602-417-9200

No:

3716836

Transaction #: 3821882

Date of Transaction: 12/07/2016

CUSTOMER:

VULTURE PEAK GOLD INC

36610 N 355TH AVE

WICKENBURG,AZ 85390-2092 US

| LINE # | QTY | DESCRIPTION | REMARKS | UNIT PRICE | TOTAL |
|-----------|------|--|----------|---------------|----------|
| 1 | 1.00 | LOCATABLE MINERALS / MINING CLAIMS- NOT NEW-UNADJUD,ONE AUTH NO. ONLY / MINING CLAIM MONEY RECEIVED CASES: AMC424817/\$490.00 | TRF (49) | - n/a - | 490.00 |
| | | | TOTA | AL: | \$490.00 |

| | | PAYMENT INFORMATION | | |
|-----|-----------|--|-------------|------------|
| 1 | AMOUNT: | 490.00 | POSTMARKED: | N/A |
| | TYPE: | CHECK | RECEIVED: | 12/07/2016 |
| _ = | CHECK NO: | 1053 | | |
| | NAME: | VPH LLC | | |
| | | BEAL, TODD | | |
| | | 36610 N 355TH AVE WICKENBURG AZ 85390-2092 US | | |

| REMARKS | |
|---------|--|
| | |
| | |

This receipt was generated by the automated BLM Collections and Billing System and is a paper representation of a portion of the official electronic record contained therein.



NOTICE!!

These documents have been scanned! Do not place un-scanned documents beneath this notice! Do not remove this notice from this file!

GPO Jacket No. 560-102 Print Order 61540 Rise Business Services, LLC Job=AZ15 5/10/2019



Box Number= AZ15037



Claim Begin-End: AMC425055-AMC425058

4 Miscellaneous

AS ESSUMENTS FRUIE

NOTICE!!

These documents have been scanned! Do not place un-scanned documents beneath this notice! Do not remove this notice from this file!

> GPO Jacket No. 560-102 Print Order 61540 Rise Business Services, LLC Job=AZ15 5/10/2019



Box Number = AZ15037



Claim Begin-End: AMC425055-AMC425058

5 Annual Filings



Form 3830-5 (June 2014)

AMC 424817 424885 424955

UNTIED STATES DEPARTMENT OF THE INTERIOR BUREAU OF LAND MANAGEMENT MAINTENANCE FEE PAYMENT FORM FOR

425238

LODE CLAIMS, MILL SITES, AND TUNNEL SITES

Remitter Name:

VPH LLC V

Mailing Address:

36610 N 355th Ave

Wickenburg, AZ 85390-2092

Check here if this is a change of address.

FOR COUNTY RECORDER'S USE

ENTERED AUG 3 1 2018

No. of claims/sites 49

x \$155 per claim/site Total due BLM

\$7,595.00

The maintenance fee may be paid by cash, check, money order, Bureau of Land Management (BLM) Declining Deposit Account, or credit card (VISA, American Express, Discover, or MasterCard). Payments must be remitted to the BLM State Office where your claim or site is recorded and received on or before September 1. If the payment is mailed, the envelope must be postmarked by a bona fide delivery service on or before September 1 and received at the proper BLM State Office within 15 calendar days after the due date. Payments may also be made by telephone using a credit card. A complete listing of BLM State Offices with their addresses and phone numbers can be found at https://doi.org/10.1001/

2. The maintenance fee for the following claim(s)/site(s) applies to the assessment year 2019.

| CLAIM/SITE NAME | BLM SERIAL NO. | | | |
|-----------------------|----------------|--|--|--|
| TM 1 | 424817 | | | |
| TM 2 | 424818 | | | |
| TM 3 | 424885 | | | |
| TM 4 | 424819 | | | |
| TM 5 | 424820 H | | | |
| TM 6 | 424821 | | | |
| TM 7 | 424822 × 30 7A | | | |
| TM 8 | 424823 Z | | | |
| TM 9 | NO | | | |
| Continued on page 1A) | 424824 | | | |

| CLAIM/SITE NAME | BLM SERIAL NO. |
|-----------------|----------------|
| TM 10 | 424825 |
| TM 11. | 424826 |
| TM 12 | 424955 |
| TM 13 | 424956 |
| TM 14 | 424957 |
| TM 15 | 424958 |
| TM 16 | 424959 |
| TM 17 | 424960 |
| TM 18 | 425055 |
| TM 19 | 425056 |
| TM 20 | 425057 |
| TM 21 | 425058 |
| TM 22 | 425238 |
| TM 23 | 425239 |
| TM 24 | 425240 |
| TM 25 | 425241 |
| TM 26 | 428309 |
| TM 27 | 428310 |
| TM 28 | 428311 |
| TM 29 | 428311 |
| TM 30 | 428313 R T T |
| TM 31 | 428314 |
| TM 32 | 428315 |
| TM 33 | 428316 |
| TM 36 | 428317 |
| ГМ 37 | 428318 |
| ГМ 39 | 428319 |
| ГМ 40 | 428320 |
| ΓM 42 | 428321 |

| CLAIM/SITE NAME | BLM SERIAL NO. |
|-----------------|----------------|
| TM 43 | 428322 |
| TM 44 | 428323 |
| TM 45 | 428324 |
| TM 46 | 428325 |
| TM 47 | 428326 |
| TM 48 | 428327 |
| TM 49 | 428328 |
| TM 50 | 428329 |
| TM 51 | 428330 |
| TM 52 | 428331 |
| TM 53 | 428332 |
| | |
| | |
| | |
| | |
| | |
| | |
| | |
| | |

RECEIVED
RECEIVED
RECEIVED
PHOENIX, ARIZONA

Re:

2019 Maintenance Fee Payment for Vulture Mine Claims

Attention:

Wendy Chalker

Dear Wendy:

Attached is the 2019 Annual Claim Maintenance Form for Vulture Mine. This form is required to be delivered to BLM prior to August 31, 2018 along with \$7,595.00 for the claims to be valid beginning September 1, 2018.

In 2018 I verified that all Quit Claim Deeds transferring ownership of the TM Claims to VPH LLC are properly on record with Maricopa County. I currently verified that all claims are properly on record with BLM, and that the claim status is 'Active' and current. Thus, all claim holdings 'conform' to valid ownership.

My billable hours for performing this task is gratis no charge. Next year I will bill for \$300 for the 2020 Maintenance Fees preparation..

Sincerely,

Jamieson Van Eaton 34 Northridge Circle Wickenburg, AZ 85390

Cell 928-231-2148 jamiesonvaneaton@gmail.com

PHOENIX, ARIZONA

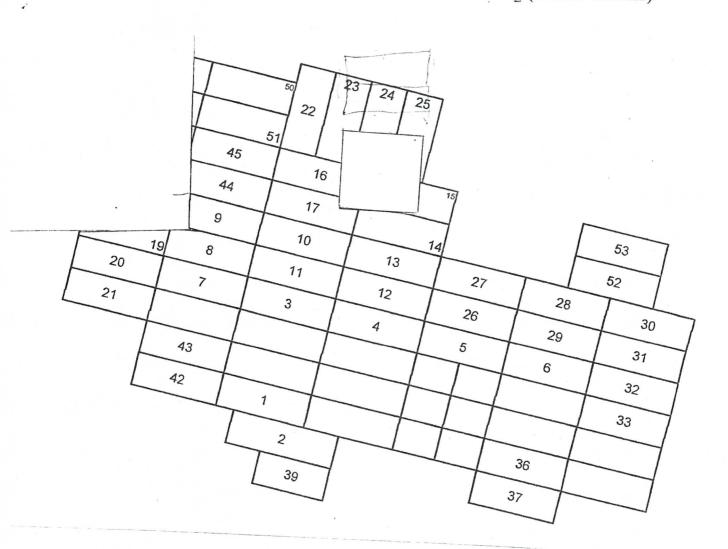
NO. OF CLAIMS

AMOUNT

RECEIPT NO.

NIT.

** RI \1-ASO**



| TM C | Claim | Percent Reduction | Vulture Min If Amended | | | | - | |
|-------|------------------|-------------------|---------------------------|----------|--|----------|------|--------|
| 8 ** | (RR) | 4 % | 20 | 101 20.0 | | 2 . | 7016 | -22 |
| 14 ** | (LH)A | 7 % | 19 | | 7 0 0 0 0 0 0 0 0 0 0 0 0 0 0 0 0 0 0 0 | 5 | | X > |
| 15 ** | (LH)A | 52 % | 10 | | | | | NR |
| 16 ** | (LH)A | 26 % | 15 | | > | < ເ | w | ST |
| 17 ** | (LH)A | 5 % | 20 | | 7 | > | 0 | TATE |
| 18 ** | (RR) | 100 % | 0 | | ANICON | <u>.</u> | U | ED |
| 19 ** | (RR) | 50 % | 10 | | 7 | 70 i | Ü | OFF |
| 23 ** | (LH)A | 9 % | 19 | | The state of the s | > 1 | N | 0 |
| 24 ** | (LH)A | 53 % | 10 | | | 1 | ~ | [1] |
| 25 ** | (LH)A | 59 % | 7 | Notes: | | | | |
| 39 ** | (HP5)A | 26 % | 15 | | ers Rounded Nearest Wh | ole M | umh | ar |
| 46 ** | (RR) | 95 % | 1 | * | Staked over a Senior Lo | | | |
| 47 ** | (RR) | 100 % | 0 | ** | Staked over a Senior Pla | | | |
| 48 * | (Red Rock)A | 5 % | 20 | A | TM Claim Amended | icci C | лаш | 1 |
| 48 ** | (RR) | 95 % | 0 | RR | Road Runner Prospector | Club | | |
| 49 * | (HP3)A | 10 % | 18 | LH | Last Hope (Van Eaton-V | | | |
| 49 ** | (RR) | 87 % | 0 | HP5 | (Van Eaton) | VCIIIZ) | , | |
| 50 * | (HP3, Red Rock)A | 86 % | 3 | HP3 | (Scott) | | | |
| 51 * | (Red Rock)A | 45 % | 11 | | ock (Van Eaton) | | | |

TM Claims have been amended in favor of Senior Claimant. No TM lode-claims staked over senior RR placer-claims have been amended.

United States Department of the Interior Bureau of Land Management

Receipt

DIV OF LANDS, MINRLS & ENERGY ONE N CENTRAL AVE PHOENIX, AZ 85004 -4427

No:

4250264

Phone: 602-417-9200

Transaction #: 4365765
Date of Transaction: 08/30/2018

CUSTOMER:

VPH LLC
36610 N 355TH AVE
WICKENBURG, AZ 85390-2092 US

| LINE # | QTY | DESCRIPTION | REMARKS | UNIT PRICE | TOTAL | | |
|-----------|------------------|---|--------------------|---------------|---------|--|--|
| 1 | 1.00 | LOCATABLE MINERALS / MINING CLAIMS- NOT NEW-UNADJUD,ONE AUTH NO. ONLY / MINING CLAIM MONEY RECEIVED CASES: AMC424817/\$7595.00 | 2019 MAINT (49) | - n/a - | 7595.00 | | |
| | TOTAL: \$7,595.0 | | | | | | |

| | PAYMENT INFORMATION | | | | | | | |
|---|---------------------|--|----------------------|--|--|--|--|--|
| 1 | AMOUNT: | 7595.00 | POSTMARKED: N/A | | | | | |
| | TYPE: | CHECK | RECEIVED: 08/30/2018 | | | | | |
| | CHECK NO: | 1358 | | | | | | |
| | NAME: | VPH LLC | × 3 | | | | | |
| | | 36610 N 355TH AVE WICKENBURG AZ 85390-2092 US | | | | | | |

| REMARKS | |
|---------|--|
| KLWAKKS | |
| | |

This receipt was generated by the automated BLM Collections and Billing System and is a paper representation of a portion of the official electronic record contained therein.

428309

| MAINTENANCE FEE PAYMENT Claimant Name: VPH LLC Address: 36610 N 355 TH Ave City: Wickenburg State: AZ Zip: 85390 - 2092 Telephone: (978) 715 6213 E-mail address: Wendy Chalker Q Volture - g roup. com Signature: Market Q Volture - g roup. com | BLM Date Stamp | PHOENIX, ARIZONA | RECEIVED NAZSTATE OFFICE 2011 AUG 24 P 2: 31 |
|--|----------------------|------------------|--|
| Signature: A Check here if this is a change of address. | , | A | CE CE |

| LINE NO. | AMC NUMBER | CLAIM/SITE NAME | COUNTY RECORDER DATA (If available) | TWP | RNG | SEC |
|-------------|---------------|-----------------|-------------------------------------|-----|-----|-------|
| 1 | 424817 | TMI | 20160904639 | 6W | 6N | 36 |
| 2 | 424818 | TM2 | 20160904640 | 6W | 6N | 36 |
| 3 | 424885 | TM3 | 20160904641 | 6W | 61 | 36 |
| 4 | 424819 | TM4 | 20160904642 | 6W | 6N | 36 |
| 5 | 424820 | TM5 | 2016090 4643 | 5W | 6N | 31 |
| 6 | 424821 | TM6 | 20160904644 | 5W | 6N | 31 |
| 7 | 424822 | TMT | 2016 090 4645 | 6W | 6N | 35 |
| 8 | 424813 | TM8 | 20160904646 | 6W | 6N | 26 36 |
| 9 | 424824 | TM9 | 20160904647 | 6W | 6N | 25:26 |
| 10 | 424825 | TM10 | 20160904648 | 6W | 6N | 25/36 |

List additional claims on Form MCF114.

Bureau of Land Management Arizona State Office www.blm.gov/az/ No. of Claims*: x \$155 = 7595 Check No: Init.

Receipt No.: 395054

For BLM Use Only

 * \$155 per lode mining claim, mill site, or tunnel site; and \$155 for each 20 acres or portion thereof for each placer mining claim.

Form: MCF112 Revised July 2014

This form is available from the Arizona Geological Survey and may be reproduced.

AUG 2 8 2017

May be used with the following forms for listing additional mining claims: Check One.

☐ Affidavit of Performance of Annual Work

Maintenance Fee Payment

■ Notice of Intent to Hold Mining Claims

☐ Notice of Non-Liability for Labor and Materials Furnished


Quit claim Deed

| BLM Date Stamp | PHOENIX, AR | 2011 AUG 24 F | RECEIVE MAZ STATE |
|----------------------|-------------|---------------|----------------------|
| | ARIZON | ? | 250 |

| LINE NO. | AMC NUMBER | CLAIM/SITE NAME | COUNTY RECORDER DATA (If available) | TWP | RNG | |
|-------------|---------------|-----------------|-------------------------------------|----------|------|--------------|
| 11 | 424826 | TMI | 20160904649 | 6w | 64 | 36 |
| 12 | 424955 | TM 12 | 20160904650 | 6W | 6N | 36 |
| 13 | 424956 | TM 13 | 20160904651 | 6 W | 61 | 36 |
| 14 | 424957 | TM14 | 2016090 4652 | 6W | 6N | 25 36 |
| 15 | 424958 | TM 15 | 20160904653 | 6W | 6N | 25 × J |
| 16 | 424959 | TM 16 | 20160904727 | 6W | 6N | 25 |
| 17 | 424960 | TM 17 | 20160904728 | 6W | 6N | 25 |
| 18 | 425055 | TMIS | 20160904729 | 6w | 61 | 26 |
| 19 | 425056 | TM 19 | 2016090 4730 | 6w | 6N | 26 ¢ 35 |
| 20 | 425057 | TM 20 | 20160904731 | 6W | 6N | 35 |
| 21 | 425058 | TM 21 | 20160904732 | 6W | 6N | 35 |
| 22 | 425238 | TM 22 | 20160904733 | 6W | 6N | 25 |
| 23 | 425239 | TM 23 | 20160904734 | 6W | 6N | 25 |
| 24 | 425240 | TM 24 | 2016090 4735 | 6W | 6N | 25 |
| 25 | 425241 | TM 25 | 2016090 4736 | 6W | 6N | 2.5 |
| 26 | 428309 | TM 26 | 20160904737 | 5w | 6N — | - 36 - 31 |
| 27 | 428310 | TM 27 | 20160904738 | ew 5W | 6N - | - 36 - 3i |
| 28 | 428311 | TM28 | 20160904739 | 5w | 6N | 31 |
| 29 | 428312 | TM 29 | 20160904740 | 5W | 6 N | 31 |

May be used with the following forms for listing additional mining claims: Check One.

- ☐ Affidavit of Performance of Annual Work
- Maintenance Fee Payment
- ☐ Notice of Intent to Hold Mining Claims
- ☐ Notice of Non-Liability for Labor and Materials Furnished
- Quit claim Deed



| | ТТ | | | | T | T |
|-------------|---------------|-----------------|--|-----|-----|----------|
| LINE NO. | AMC NUMBER | CLAIM/SITE NAME | COUNTY RECORDER DATA (If available) | TWP | RNG | SEC |
| 30 | 429313 | Tm 30 | 20160904741 | 5W | 6N | 31 |
| 31 | 428314 | TM31 | 20160904937 | 5W | 6 N | 31 |
| 32 | 428315 | TM32 | 20160904938 | 5W | 6 N | 31 |
| 33 | 428316 | TM 33 | 20160904939 | 5W | 6N | 31 |
| 34 | 428317 | TM 36 | 20160904940 | 5W | 6N | 31 |
| 35 | 428318 | TM 37 | 20160904941 | 5W | 62 | 31 |
| 36 | 428319 | TM 39 | 20160904942 | 6W | 6N | 36 |
| 37 | 428320 | TM40 | 20160904943 | 6W | 6N | 35 |
| 38 | 428321 | TM 42 | 20160904944 | 6W | 6N | 35 ½ 36 |
| 39 | 428321 | TM 43 | 20160904945 | 6W | 61/ | 35 £ 36 |
| 40 | 428323 | TM 44 | 20160904946 | 6W | 67 | 25,26 |
| 41 | 428324 | TM 45 | 20160904947 | 6W | 62 | 25 |
| 42 | 428325 | TM46 | 20160904948 | 6W | 6N | 25 } 26 |
| 43 | 428326 | TM 47 | 20160904949 | 6w | 6N | 26 |
| 44 | 428327 | TM48 | 20160904950 | 6W | 6N | 25 \$ 26 |
| 45 | 428328 | TM 49 | 20160904951 | 6w | 61 | 25 - 26 |
| 46 | 428329 | TM 50 | 20160904952 | 6w | 6N | 25 |
| 47 | 428330 | TM51 | 20160904953 | 6W | 6N | 2.5 |
| 48 | 428331 | TM52 | 20160904954 | SW | 61 | 30 \$ 31 |
| | | | | | г | MCE114 |

May be used with the following forms for listing additional mining claims:

Check One.


Check One.

☐ Affidavit of Performance of Annual Work

☐ Notice of Intent to Hold Mining Claims

☐ Notice of Non-Liability for Labor and Materials Furnished

Quit claim Deed



| | 4140 | | COUNTY RECORDER | | T | |
|-------------|---------------|-----------------|---------------------|-------------------|-----|-------|
| LINE NO. | AMC NUMBER | CLAIM/SITE NAME | DATA (If available) | TWP | RNG | SEC |
| 49 | 428332 | TM 53 | 20160904955 | 5W | 6N | 30:31 |
| | | | , | | | |
| | | 4 | | | | |
| | | | | | | |
| | , | | | | | |
| | | | | , | | |
| | | | | | | |
| | | | | | | |
| | | | | | | |
| | | 4 | | | | |
| | | | | | | |
| | | | | | | |
| , | | | | | | |
| | | | | The second second | | |
| | | | | | | |
| | | | | | | |
| | | | | | | |
| | | | | | | |
| | | | | | | |

United States Department of the Interior Bureau of Land Management

Receipt

DIV OF LANDS, MINRLS & ENERGY ONE N CENTRAL AVE PHOENIX, AZ 85004 -4427 Phone: 602-417-9200

No:

3956547

Transaction #: 4066305
Date of Transaction: 08/24/2017

CUSTOMER:

VPH LLC
36610 N 355TH AVE
WICKENBURG,AZ 85390-2092 US

| LINE # | QTY | DESCRIPTION | REMARKS | UNIT PRICE | TOTAL | | |
|-----------|--------|--|------------------|---------------|---------|--|--|
| 1 | 1.00 | Z and the second | MAINT 2018/49 | - n/a - | 7595.00 | | |
| | TOTAL: | | | | | | |

| | PAYMENT INFORMATION | | | | | | | |
|---|---------------------|---|-------------|------------|--|--|--|--|
| 1 | AMOUNT: | 7595.00 | POSTMARKED: | N/A | | | | |
| | TYPE: | CHECK | RECEIVED: | 08/24/2017 | | | | |
| | CHECK NO: | 1202 | | | | | | |
| | | VPH LLC 36610 N 355TH AVE WICKENBURG AZ 85390-2092 US | | | | | | |

| REMARKS | |
|---------|--|
| | |

This receipt was generated by the automated BLM Collections and Billing System and is a paper representation of a portion of the official electronic record contained therein.

| | | | = | |
|---|--------------------------------------|----------|------------------|--------------|
| MAINTENANCE FEE PAYMENT | | 10E | <u>~</u> | A L |
| Claimant Name: VULTURE PEAK GOLD INC. | | <u> </u> | AUG 2 | REG Z S I |
| Address: 3 do 10 N. 355 € AVE | BLM | <u> </u> | 2 | Z.E |
| City: WICKEN BURG State: A7 Zip: 85390 | Date Stamp | RIZ | \triangleright | 00 |
| Telephone: 289-259-8765 | Samp | N 0 | ••• | FFIC |
| E-mail address: ROD, PRAT @ VULTURGRAKGOLD, COM | | D | ω ω | G |
| Signature: | | | | |
| ☐ Check here if this is a change of address. | Lancon and the second and the second | | | |

| LINE NO. | AMC NUMBER | CLAIM/SITE NAME | COUNTY RECORDER DATA (If available) | TWP | RNG | SEC |
|-------------|---------------|-----------------|--|-----|-----|-----|
| 1 | 424817 | TMI | 2013-0937947 | 60 | 6W | 36 |
| 2 | 424818 | TM2 | 2013 -0937 948 | 6N | 6w | 36 |
| 3 | 424885 | Tm 3 | 2013-0937949 | 6,0 | low | 36 |
| 4 | 424 819 | TMY | 2013 - 0937 950 | 6N | 6W | 36 |
| 5 | 424 820 | TM5 | 2013-0937951 | 6N | 600 | 36 |
| 6 | 424 821 | TMG | 2013-0937 952 | GN | 600 | 31 |
| 7 | 424922 | TM7 | 2013-0937953 | GN | 6W | 36 |
| 8 | 424 823 | TM8 | 2013-0937 954 | 6N | 6W | 360 |
| 9 | 424824 | TM9 | 2013 -0937 955 | 6N | low | 25 |
| 10 | 424825 | TM10 | 2013 -0937 956 | 6N | 600 | 36 |

List additional claims on Form MCF114.

(PAGE 1 of 4)

Bureau of Land Management Arizona State Office

No. of Claims*: $\frac{49}{3258}$ x \$155 = $\frac{7}{595}$ Check No: $\frac{49}{3258}$ Init.

Receipt No.: 3/3691

For BLM Use Only

^{* \$155} per lode mining claim, mill site, or tunnel site; and \$155 for each 20 acres or portion thereof for each placer mining claim.

May be used with the following forms for listing additional mining claims: Check One.

- Affidavit of Performance of Annual Work
- Maintenance Fee Payment
- Notice of Intent to Hold Mining Claims
- Notice of Non-Liability for Labor and Materials Furnished
 - Quit claim Deed

424959

425238

| BLM Date Stamp | PHOENIX, ARIZONA | 2016 AUG 22 A 11: 3 | BLM AZ STATE OFFICE |
|----------------------|------------------|---------------------|---------------------|
| | | | 3.33 |

| | NUMBER | CLAIM/SITE NAME | COUNTY RECORDER DATA (If available) | TWP | RNG | SEC |
|-----|---------|-----------------|-------------------------------------|-----|-----|------|
| 11 | 424826 | TMI | 2013-0937957 | 6N | 6W | 36 |
| 12 | 424955 | TM 12 | 2013-0937958 | 62 | iew | 36 |
| 13 | 424956 | TM 13 | 2013-0937959 | 6N | 6W | 36 |
| 14 | 424957 | TMIY | 2014-0365661 | 60 | Cow | 25 |
| 15 | 424958 | TM 15 | 2014-0365662 | 6N | 6W | 26 |
| 16 | 424959 | TM16 | 2014-03657663 | 6N | low | 25 |
| 17 | 424960 | TM17 | 2014-0365264 | 6N | 600 | 25 |
| 18 | 425055 | TM 18 | 2013-0937964 | 6,1 | law | 26 |
| 19 | 425056 | TM 19 | 2013-0937965 | 6N | LOW | 35 |
| .20 | 425057 | TM20 | 2013-0937-966 | 62 | (au | 35 |
| 31 | 425058 | TM21 | 2013-0937967 | 6N | 600 | 35 |
| 22 | 425238 | TM 22 | 2013-0937968 | GN | 600 | 25 |
| 23 | 425239 | TM 23 | 2014-0365665 | 6N | low | 25 |
| 24 | 425,240 | TM24 | 2014-0365666 | GN | 600 | 25 |
| 25 | 425 241 | TM 25 | 2014-0365667 | 6N | lan | -رير |
| 26 | 42839 | TM26 | 2014-0442627 | 6N | 6W | 36 |
| 27 | 428310 | TM27 | 2014-0442628 | 6N | 600 | 36 |
| 78 | 428311 | TM 28 | 2014-0442629 | 6N | 5w | 31 |
| 29 | 428312 | TM29 | 2014-0442630 | 6N | 5W | 31 |

(PAGE 2044)

May be used with the following forms for listing additional mining claims:

Check One.

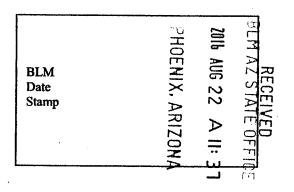
☐ Affidavit of Performance of Annual Work

Maintenance Fee Payment

■ Notice of Intent to Hold Mining Claims

☐ Notice of Non-Liability for Labor and Materials Furnished

Quit claim Deed



| LINE NO. | AMC NUMBER | CLAIM/SITE NAME | COUNTY RECORDER DATA (If available) | TWP | RNG | SEC |
|-------------|---------------|-----------------|-------------------------------------|-----|------|-----|
| 30 | 428 313 | Tn 30 | 204-0442631 | 6N | 570 | 31 |
| 31 | 428 314 | TM 31 | 2014-0442632 | 62 | 5W | 3(|
| 32 | 428 315 | Tm 32 | 2014-0442633 | 6 N | SW | 31 |
| 33 | 428 316 | TM 33 | 2014-0442634 | 6N | 5W | 31 |
| 34 | 428317 | TM36 | 2014-0442635 | 62 | 5W | 31 |
| 35 | 428 318 | Tm 37 | 2014-0442636 | 6N | 5W | 31 |
| 36 | 428 319 | Tm 39 | 2015-0308864 | 6N | 600 | 36 |
| 37 | 428320 | Tm 40 | 2014-0442638 | 6N | 6W | 360 |
| 38 | 428 221 | TM42 | 2014-0442639 | 6N | COW | 36 |
| 39 | 428 322 | TM43 | 2014-0442640 | 6N | 6W | 36 |
| 40 | 428 323 | TM 44 | 2014-0442641 | 6N | COLU | 25 |
| 41 | 428324 | TM 45 | 2014-0442642 | 6N | low | 25 |
| 42 | 428 325 | 7m 46 | 2014-0442643 | 6N | low | 26 |
| 43 | 428326 | TM47 | 2014-0442644 | 6N | 6W | 26 |
| 44 | 438327 | Dn 48 | 2015-0308865 | 6N | low | 25 |
| 45 | 428 328 | m49 | 2015-0308866 | 6N | low | 25 |
| 46 | 428 329 | TM 50 | 2015-0308867 | 6N | 6w | 25 |
| 47 | 428 330 | 7M51 | 2015-0308868 | 6N | 6W | 25 |
| 48 | 428 331 | TM 52 | 2014-0442649 | 6N | 5W | _30 |

(PAGE 3044)

Form MCF114 Revised July 2014

May be used with the following forms for listing additional mining claims:

Check One.


☐ Affidavit of Performance of Annual Work

Maintenance Fee Payment

☐ Notice of Intent to Hold Mining Claims

Notice of Non-Liability for Labor and Materials Furnished

Quit claim Deed



| LINE NO. | AMC NUMBER | CLAIM/SITE NAME | COUNTY RECORDER DATA (If available) | TWP | RNG | SEC |
|----------------|---------------|-----------------|--|-----|-----|-----|
| 49 | 428 332 | Tm53 | 2014 - 0442650 | 62 | 5W | 30 |
| | | | | | | |
| | | | | | | |
| | | | | | | |
| | | | | | | |
| | | | | | | |
| | | | | | | |
| | | | | | | |
| | | | | | | |
| | | | | | | |
| , | | | | | | |
| , . | | | | | | |
| | | | | | | |
| | | | | | | |

(PAGE 4 0 F4)

Form MCF114 Revised July 2014

United States Department of the Interior Bureau of Land Management

Receipt

DIV OF LANDS, MINRLS & ENERGY ONE N CENTRAL AVE PHOENIX, AZ 85004 -4427 Phone: 602-417-9200

No:

3636810

Transaction #: 3740677

Date of Transaction: 08/22/2016

CUSTOMER:

VULTURE PEAK GOLD INC

36610 N 355TH AVE


WICKENBURG, AZ 85390-2092 US

| LINE # | QTY | DESCRIPTION | REMARKS | UNIT PRICE | TOTAL | | |
|-----------|----------------|---|------------------|---------------|---------|--|--|
| 1 | 1.00 | LOCATABLE MINERALS / MINING CLAIMS- NOT NEW-UNADJUD,ONE AUTH NO. ONLY / MINING CLAIM MONEY RECEIVED CASES: AMC424817/\$7595.00 | MAINT 2017/49 | - n/a - | 7595.00 | | |
| | TOTAL: \$7,595 | | | | | | |

| | PAYMENT INFORMATION | | | | | | | | |
|---|---------------------|--|-------------|------------|--|--|--|--|--|
| 1 | AMOUNT: | 7595.00 | POSTMARKED: | N/A | | | | | |
| | TYPE: | CHECK | RECEIVED: | 08/22/2016 | | | | | |
| | CHECK NO: | 822585 | 322585 | | | | | | |
| | | ARIZONA ESCROW AND FINANCIA 3333 E CAMELBACK RD STE 110 PHOENIX AZ 85018 US | AL CORP | | | | | | |

| REMARKS | | |
|----------|------|--|
| KEWIAKKS | | |
| | , | |
| | | |
| | | |

This receipt was generated by the automated BLM Collections and Billing System and is a paper representation of a portion of the official electronic record contained therein.



MAINTENANCE FEE PAYMENT

Claimant Name: Vulture Peak Gold Inc.

Address: 3660 N. 355th Avenue.

City: Wickenburg State: AZ Zip: 85390

Telephone: 289-259-8765

E-mail address: Rod. Drat O vulture peak gold. Com

Signature: All Feat

Check here if this is a change of address.

| Che | ck here if this is | a change of address. | | | 201 | <u>ب</u> ب |
|-------------|--------------------|----------------------|--|-----|-----|------------|
| LINE NO. | AMC NUMBER | CLAIM/SITE NAME | COUNTY RECORDER DATA (If available) | TWP | RNG | SEC |
| 1 | 424817 | Tmi | 2013-0937947 | Gn | 6W | 36 |
| 2 | 424818 | Tm2 | 2013-0937948 | Lon | Low | 34 |
| 3 | 424885 | Tm3 | 2013-0937949 | Con | 6W | 34 |
| 4 | 424819 | Tm4 | 2013-0937950 | len | 60 | 36 |
| 5 | 424820 | Tm 5 | 2013-0937951 | 601 | Lew | 36 |
| 6 | 424821 | TM 6 | 2013-0937952 | 61 | 5W | 31 |
| 7 | 424822 | 7m 7 | 2613-0937953 | 601 | 6W | 36 |
| 8 | 424823 | TM 8 | 2013-0937954 | lon | 6W | 34 |
| 9 | 424824 | Tm 9 | 2013-0937955 | 6n | 640 | 25 |

List additional claims on Form MCF114.

Cpage (of 4)

424825 TM 16

Bureau of Land Management Arizona State Office

www.blm.gov/az/

No. of Claims*: 49 x \$155 = 7595

Check No: 1143 Init.

Receipt No.: 3382049

For BLM Use Only

2013-0937956

Form: MCF112 Revised July 2014

This form is available from the Arizona Geological Survey and may be reproduced.

Row

 $^{^{*}}$ \$155 per lode mining claim, mill site, or tunnel site; and \$155 for each 20 acres or portion thereof for each placer mining claim.

May be used with the following forms for listing additional mining claims: Check One.

Affidavit of Performance of Annual Work

Maintenance Fee Payment

Notice of Intent to Hold Mining Claims

☐ Notice of Non-Liability for Labor and Materials Furnished

Quit claim Deed

| | | 2 |
|-------|------|------|
| *** | 20 | ס |
| | | |
| Jump | >< | w |
| Stamp | 10 h | A C |
| Date | 771 | 7722 |
| BLM | | 2015 |

RECEIVED M AZ STATE OF

| | | | | | 7 | |
|-------------|---------------|-----------------|--|------|------|-----|
| LINE NO. | AMC NUMBER | CLAIM/SITE NAME | COUNTY RECORDER DATA (If available) | TWP | RNG | SEC |
| 11 | 424826 | TMII | 2013-0937957 | 6n | le W | 36 |
| 12. | 424955 | Tm 12 | 2013-0937958 | 6n | 600 | 36 |
| 13 | 424956 | Tm 13 | 2613-0937959 | 6n | 6W | 36 |
| 14 | 424957. | Tm 14 | 2014-0365661 | GR | 6W | 25 |
| 15 | 424958. | Tm 15 | 2014-0365662 | 67 | 6W | 26 |
| 14 | 424959. | Tm 16 | 2014-0365663 | lon | 6W | 25 |
| 17 | 424960. | TM 17 | 2014-0365664 | lon | Lew | 25 |
| 18 | 425055 | Tm 18 | 2013-0937964 | len. | 6w | 24 |
| 19 | 425056 | Tm 19 | 2013-0937965 | bn | 6W | 35 |
| 20 | 425057 | TM20 | 2013-0937966 | bre | 6W | 35 |
| 21 | 425058 | 7m 21 | 2013-0937967 | 612 | 6W | 35 |
| 22 | 425238 | m22 | 2013-0937968 | bn | bW | 25 |
| 23 | 425239. | Tm a3 | 2014-D365645 | lon | 6W | 25 |
| 24 | 425240. | m 24 | 2014-0365666 | Len | 6W | 25 |
| 25 | 425241 | 7m 25 | 2014-0365667 | lon | le W | 25 |
| 26 | 428369 | 7m26 | 204-0442627 | GA | Lew | 36 |
| 27 | 428310 | TM 27 | 2014-0442628 | 6n | 6 W | 36 |
| 28 | 428311 | 7m 28 | 2014-0442629 | 6n | 5W | 3/ |
| 29 | 428312 | m29 | 2014-0442630 | 6n | 5ω | 31 |
| | | 2 / 1 | | | | |

Cpage 2 of 4)

Form MCF114 Revised July 2014

| SUPPLEMENTAL ATTACHMENT | | | | | | | |
|--|--|-----------------------|---------------|----------------------|-----|----------------------|---------------------------|
| addition Check (Aff Ma Ma No | nal mining clain One. fidavit of Perfor hintenance Fee hice of Intent to | rmance of Annual Work | als Furnished | BLM Date Stamp | | PROENUX, ARIZON | 2015 AUG 31 P 2: |
| LINE NO. | AMC NUMBER | CLAIM/SITE NAME | COUNTY REC | ORDER | TWP | RNĞ | -9EC |
| 49 | 428332 | 7m 53 | 2614-64 | | lon | 5ω | 30 |
| | | | | | | | |
| | | | | | | - | |
| | | | | | | | - |
| | | | | | | | |
| | | | | | | | |
| | | | | | | | |
| | | | | | | | |
| | | | | | | | |
| | | | | | | | |
| \neg | | | | | | | |
| | | | | | | | |
| | | | | | | | |
| | | | | | | | |
| | | | | | | | |
| _ | | | | | | | |
| | | 10 4 ml 4) | , | | | | |
| | Cpa | rge 40f4) | | | | Form M Revised Ju | I CF114 ly 2014 |

May be used with the following forms for listing additional mining claims: Check One.


Affidavit of Performance of Annual Work

Maintenance Fee Payment

☐ Notice of Intent to Hold Mining Claims

Notice of Non-Liability for Labor and Materials Furnished

Quit claim Deed



| LINE NUMBER CLAIM/SITE NAME COUNTY RECORDER DATA (If available) TWP RNG SEC 30 428313 TM 30 2014-0442431 6n 5w 31 31 428314 TM 31 2014-0442433 6n 5w 31 32 428315 TM 32 2014-0442434 6n 5w 31 33 428316 TM 33 2014-0442434 6n 5w 31 34 428317 TM 36 2014-0442435 6n 5w 31 35 428318 TM 37 2014-0442435 6n 5w 31 35 428318 TM 37 2014-0442436 6n 5w 31 36 428319 TM 39 2015-0308864 6n 6w 36 37 428320 TM 40 2014-0442436 6n 6w 36 37 428320 TM 42 2014-0442436 6n 6w 36 39 428321 TM 42 2014-0442640 6n 6w 36 39 428323 TM 44 2014-0442640 6n 6w 35 40 428323 TM 45 2014-0442640 6n 6w 25 41 428324 TM 45 2014-0442640 6n 6w 25 42 428325 TM 46 2014-0442646 6n 6w 26 44 428327 TM 48 2015-0308865 6n 6w 26 44 428327 TM 48 2015-0308866 6n 6w 25 45 428329 TM 50 2015-0308867 6n 6w 25 47 428330 TM 51 2015-0308868 6n 6w 25 47 428330 TM 51 2015-0308868 6n 6w 25 48 428331 TM 52 2014-0442649 6n 5w 30 | | 7 | T | | | | _0 |
|---|----|----------|-----------------|--------------|-----|-----|-----|
| 31. 428314 TM 31 2014-0442633 60 5W 31 32. 428315 TM 32 2014-0442634 60 5W 31 34. 428316 TM 33 2014-0442634 60 5W 31 35. 428318 TM 37 2014-0442636 60 5W 31 36. 428318 TM 37 2014-0442636 60 5W 31 36. 428318 TM 37 2014-0442636 60 5W 31 36. 428319 TM 39 2015-0308864 60 6W 36 38. 428321 TM 42 2014-0442638 60 6W 36 39. 428323 TM 43 2014-0442640 60 6W 36 40. 428323 TM 44 2014-0442640 60 6W 25 41. 428324 TM 45 2014-0442640 60 6W 25 42. 428325 TM 46 2014-0442640 60 6W 25 43. 428327 TM 48 2014-0442640 60 6W 25 44. 428328 TM 46 2014-0442640 60 6W 25 44. 428328 TM 46 2014-0442640 60 6W 25 44. 428328 TM 47 2014-0442640 60 6W 25 44. 428328 TM 49 2015-0308866 60 6W 25 45. 428328 TM 49 2015-0308866 60 6W 25 47. 428330 TM 50 2015-0308867 60 6W 25 | | | CLAIM/SITE NAME | | TWP | RNG | SEC |
| 32 428315 TM 32 2014-0442L33 60 5W 31 33 428316 TM 33 2014-0442L34 60 5W 31 34 428317 TM 36 2014-0442L36 60 5W 31 35 428318 TM 37 2014-0442L36 60 5W 31 36 428318 TM 37 2014-0442L36 60 5W 31 36 428320 TM 40 2014-0442L38 60 6W 36 38 428321 TM 42 2014-0442L39 60 6W 36 39 428322 TM 43 2014-0442L40 60 6W 36 40 428323 TM 44 2014-0442L41 60 6W 25 41 428324 TM 45 2014-0442L41 60 6W 25 42 428325 TM 46 2614-0442L43 60 6W 25 43 428325 TM 46 2614-0442L43 60 6W 26 43 428327 TM 48 2015-0308866 60 6W 25 44 428327 TM 48 2015-0308866 60 6W 25 45 428328 TM 49 2015-0308866 60 6W 25 47 428320 TM 50 2015-0308868 60 6W 25 | 30 | 428313 | Tm 30 | 2014-0442431 | 6n | 5W | 3/ |
| 33 428316 7m 33 2014-0442634 60 5W 31 34 428317 7m 36 2014-0442635 60 5W 31 35 428318 7m 37 2014-0442636 60 5W 31 36 428319. 7m 39 2015-0308864 60 6W 36 37 428320 7m 40 2014-0442638 60 6W 36 38 428321 7m 42 2014-0442639 60 6W 36 39 428322 7m 43 2014-0442640 60 6W 36 40 428323 7m 44 2014-0442640 60 6W 25 41 428324 7m 45 2014-0442640 60 6W 25 42 428325 7m 46 2014-0442640 60 6W 25 43 428325 7m 46 2014-0442640 60 6W 26 43 428326 7m 47 2014-0442640 60 6W 26 44 428327 7m 48 2015-0308865 60 6W 25 45 428328 7m 49 2015-0308866 60 6W 25 46 428329 7m 50 2015-0308868 60 6W 25 | 31 | <u> </u> | 7m 3/ | | lon | 5W | |
| 34 428317 7m 36 2014-0442635 6N 5W 31 35 428318 7m 37 2014-0442636 6N 5W 31 36 428319. 7m 39 2015-0308864 6N 6W 36 37 428320 7m 40 2014-0442638 6N 6W 36 38 428321 7m 42 2014-0442639 6N 6W 36 39 428322 7m 43 2014-0442640 6N 6W 25 40 428323 7m 44 2014-0442640 6N 6W 25 41 428324 7m 45 2014-0442640 6N 6W 25 42 428325 7m 46 2014-0442640 6N 6W 25 43 428325 7m 46 2014-0442644 6N 6W 26 44 428327 7m 48 2015-0308865 6N 6W 25 45 428328 7m 49 2015-0308866 6N 6W 25 46 428329 7m 50 2015-0308866 6N 6W 25 47 428320 7m 51 2015-0308868 6N 6W 25 | 32 | 428315 | 7m 32 | 2014-0442633 | 601 | 5W | 31 |
| 35 428318 TM 37 2014-0442636 61 5W 31 36 428319. TM 39 2015-0308864 61 6W 36 37 428320 TM 40 2014-0442638 61 6W 36 38 428321 TM 42 2014-0442639 61 6W 36 39 428322 TM 43 2014-0442640 61 6W 36 40 428323 TM 44 2014-0442641 61 6W 25 41 428324 TM 45 2014-0442640 61 6W 25 42 428325 TM 46 2614-0442644 61 6W 26 43 428325 TM 46 2614-0442644 61 6W 26 44 428327 TM 48 2015-0308865 61 6W 25 45 428328 TM 49 2015-0308866 61 6W 25 46 428329 TM 50 2015-0308867 61 6W 25 47 428320 TM 51 2015-0308868 61 6W 25 | 33 | 428316 | 7m 33 | 2014-0442434 | 601 | 5W | 31 |
| 36 428319. 7m 39 2015-0308864 6n 6w 36 37 428320 7m 40 2014-0442638 6n 6w 36 38 428321 7m 42 2014-0442640 6n 6w 36 39 428323 7m 44 2014-0442640 6n 6w 25 41 428323 7m 45 2014-0442640 6n 6w 25 42 428323 7m 46 2014-0442640 6n 6w 25 42 428325 7m 46 2014-0442640 6n 6w 25 42 428325 7m 46 2014-0442640 6n 6w 25 43 428326 7m 47 2014-0442644 6n 6w 26 44 428327 7m 48 2015-0308865 6n 6w 25 45 428328 7m 49 2015-0308866 6n 6w 25 46 428329 7m 50 2015-0308867 6n 6w 25 | 34 | 428317 | 7m 36 | 2014-0442635 | 611 | 5ω | 31 |
| 37 428320 7m 40 2014-0442638 6n 6w 36 38 428321 7m 42 2014-0442639 6n 6w 36 39 428322 7m 43 2014-0442640 6n 6w 36 40 428323 7m 44 2014-0442640 6n 6w 25 41 428324 7m 45 2014-0442640 6n 6w 25 42 428325 7m 46 2014-0442640 6n 6w 25 42 428325 7m 46 2014-0442644 6n 6w 26 43 428326 7m 47 2014-0442644 6n 6w 26 44 428327 7m 48 2015-0308865 6n 6w 25 45 428328 7m 49 2015-0308866 6n 6w 25 47 428330 7m 50 2015-0308868 6n 6w 25 | 35 | 428318 | 7m 37 | 2014-0442636 | 60 | 5ω | 3/ |
| 38 428321 TM 42 2014-0442639 60 60 36 39 428322 7M 43 2014-0442640 60 60 36 40 428323 TM 44 2014-0442640 60 60 25 41 428324 TM 45 2014-0442640 60 60 25 42 428325 TM 46 2614-0442643 60 60 26 43 428326 TM 47 2014-0442644 60 60 26 44 428327 TM 48 2015-0308865 60 60 25 45 428328 TM 49 2015-0308866 60 60 25 46 428329 TM 50 2015-0308866 60 60 25 | 36 | 428319. | m 39 | 2015-0308864 | 6n | 6W | 36 |
| 39 428322 7m 43 2014-0442640 6n 6w 36 40 428323 7m 44 2014-0442641 6n 6w 25 41 428324 7m 45 2014-0442640 6n 6w 25 42 428325 7m 46 2614-0442643 6n 6w 26 43 428326 7m 47 2014-0442644 6n 6w 26 44 428327 7m 48 2015-0308865 6n 6w 25 45 428328 7m 49 2015-0308866 6n 6w 25 46 428329 7m 50 2015-0308867 6n 6w 25 47 428330 7m 51 2015-0308868 6n 6w 25 | 37 | 428320 | 7m40 | 2014-0442638 | Gn | 6W | 36 |
| 40 428323 7m 44 2014-0442641 6n 6w 25 41 428324 7m 45 2014-0442642 6n 6w 25 42 428325 7m 46 2614-0442643 6n 6w 26 43 428326 7m 47 2014-0442644 6n 6w 26 44 428327 7m 48 2015-0308865 6n 6w 25 45 428328 7m 49 2015-0308866 6n 6w 25 46 428329 7m 50 2015-0308867 6n 6w 25 47 428330 7m 51 2015-0308868 6n 6w 25 | 38 | 428321 | Tm 42 | 2014-0442639 | 6n | Lew | 36 |
| 41 428324 Jm 45 2014-0442643 60 60 25 42 428325 Jm 46 2614-0442644 60 60 26 43 428326 Jm 47 2014-0442644 60 60 26 44 428327 Jm 48 2015-0308865 60 60 25 45 428328 Jm 49 2015-0308866 60 60 60 25 46 428329 Jm 50 2015-0308867 60 60 25 47 428330 Jm 51 2015-0308868 60 60 60 25 | 39 | 428322 | 7m 43 | 2014-0442640 | 600 | 6w | 36 |
| 42 428325 Jm 46 2614-0442643 60 60 26 43 428326 Jm 47 2014-0442644 60 60 26 44 428327 Jm 48 2015-0308865 60 60 25 45 428328 Jm 49 2015-0308866 60 60 60 25 46 428329 Jm 50 2015-0308867 60 60 25 47 428330 Jm 51 2015-0308868 60 60 60 25 | 40 | 428323 | Im 44 | 2014-0442641 | bn | 6w | 25 |
| 43 428326 7m 47 2014-0442644 6n 6w 26 44 428327. 7m 48 2015-0308865 6n 6w 25 45 428328. 7m 49 2015-0308866 6n 6w 25 46 428329 7m 50 2016-0308867 6n 6w 25 47 428330 7m 51 2015-0308868 6n 6w 25 | 41 | 428324 | Jm 45 | 2014-0442642 | lon | 6W | 25 |
| 44 428327. TM 48 2015-0308865 69 6W 25 45 428328. TM 49 2015-0308866 69 6W 25 46 428329 TM 50 2015-0308867 69 6W 25 47 428330 TM 51 2015-0308868 69 6W 25 | 42 | 428325 | Jm 46 | 2614-0442643 | lon | lew | 26 |
| 45 428328. 7m 49 2015-0308866 69 6W 25 46 428329 7m 50 2015-0308867 69 6W 25 47 428330 7m 51 2015-0308868 69 6W 25 | 43 | 428326 | Jm 47 | 2014-0442644 | 6n | 6W | 26 |
| 46 428329 TM 50 2015-0308868 60 60 60 25 47 428330 TM 51 2015-0308868 60 60 25 | 44 | 428327. | 7m 48 | 2015-0308865 | 611 | 6W | 25 |
| 46 428329 TM 50 2015-0308867 69 6W 25 47 428330 TM 51 2015-0308868 69 6W 25 | 45 | 428328. | m 49 | 2015-0308866 | 67 | 6W | 25 |
| 47 428330 7m 51 2015-0308868 60 6W 25 | 46 | 428329 | 7m 50 | | 67 | 6W | 25 |
| 40 412221 72 22 | | 428330 | Tm 51 | | 60 | 6W | 25 |
| | 48 | 428331 | 7m 52 | | 6n | 5ω | 30 |

(page 3 of 4)

Form MCF114 Revised July 2014

United States Department of the Interior

Bureau of Land Management LANDS/RECREATION & PLANNING ONE N CENTRAL AVE PHOENIX, AZ 85004 -2203 Phone: 602-417-9200

Receipt

No:

3382048

| Transaction #: 3480355 Date of Transaction: 08/31/2015 | |
|---|-----------|
| | CUSTOMER: |
| VULTURE PEAK GOLD INC 3370 N HAYDEN RD STE 123-515 SCOTTSDALE,AZ 85251-6632 US | |

| LINE # | QTY | DESCRIPTION | REMARKS | UNIT PRICE | TOTAL | |
|-----------|--------------|--|------------------|---------------|---------|--|
| 1 | 1.00 | LATITITADO ONI V / MININIO CI AIM MONEV DECEIVED | 2016 MAINT/49 | - n/a - | 7595.00 | |
| | TOTAL: \$7,5 | | | | | |

| | PAYMENT INFORMATION | | | | | | |
|---|---------------------|--|-------------|------------|--|--|--|
| 1 | AMOUNT: | 7595.00 | POSTMARKED: | N/A | | | |
| | TYPE: | CHECK | RECEIVED: | 08/31/2015 | | | |
| | CHECK NO: | 1143 | | | | | |
| | | VULTURE PEAK GOLD INC 36610 N 355TH AVENUE WICKENBURG AZ 85390-2092 US | | | | | |

| REMARKS | |
|---------|--|
| | |
| | |

This receipt was generated by the automated BLM Collections and Billing System and is a paper representation of a portion of the official electronic record contained therein.

MAINTENANCE FEE PAYMENT Claimant Name: Vulture Peak Gold Inc. Address: 3370 N. Hayden Rd. - Ste 123-515 City: Scottsdale State: AZ Zip: 85251-6632 U.S **BLM** Date Telephone: 928671 0663 Stamp E-mail address: hazcamrs e yahoo, com Signature: Check here if this is a change of address.

| LINE NO. | AMC NUMBER | CLAIM/SITE NAME | COUNTY RECORDER DATA (If available) | TWP | RNG | SEC |
|-------------|---------------|-----------------|-------------------------------------|------|-----|-----|
| 1 | 424817 | TMI | 2013-0937947 | 6N | 6W | 36 |
| 2 | 424818 | TMZ | 2013-0937948 | 610 | 6W | 36 |
| 3 | 424885 | TM3 | 2013 - 0937949 | 6N | 6W | 36 |
| 4 | 424819 | TM4 | 2013-0937950 | 6N | 6W | 36 |
| 5 | 424820 | TM5 | 2013-0937951 | 6N | 6W | 36 |
| 6 | 424821 | TM6 | 2013-0937952 | 6N | 5W | 31 |
| 7 | 424822 | TM7 | 2013-0937953 | 6N | 6W | 36 |
| 8 | 424823 | TM8 | 2013-0937954 | BN | 6W | 36 |
| 9 | 424824 | TM9 | 2013-6937955 | SN | ber | 25 |
| 10 | 424825 | TMIO | 2013-6937956 | - | 6W | 36 |
| | | | 1 17170 | 1070 | - | 20 |

List additional claims on Form MCF114.

Bureau of Land Management Arizona State Office www.blm.gov/az/

No. of Claims:

Check No: (Init.


Receipt No.: 31

For BLM Use Only

Form: MCF112 Revised July 2009

This form is available from the Arizona Department of Mines and Mineral Resources and may be reproduced.





May be used with the following forms for listing additional mining claims: Check One.

- ☐ Affidavit of Performance of Annual Work
- ☐ Notice of Intent to Hold Mining Claims
- ☐ Notice of Non-Liability for Labor and Materials Furnished

| BLM Date Stamp | PHOENIX, ARIZON | RECEIVED AZ STATE OFF |
|----------------------|-----------------|-----------------------|

| LINE NO. | AMC NUMBER | CLAIM/SITE NAME | COUNTY RECORDER DATA (If available) | TWP | RNG | SEC |
|-------------|---------------|-----------------|-------------------------------------|-----|-----|-----|
| 11 | 424826 | TMII | 2013-0937957 | 6N | 6W | 36 |
| 12 | 424 955 | TM12 | 2013-0937958 | 6N | 6W | 36 |
| 13 | 424 956 | TM13 | 2013-0937959 | 6N | 6W | 36 |
| 14 | 424957 | TM14 | 2013-0937950 | 6N | 6W | 25 |
| 15 | 424958 | TM15 | 2013-093796) | 6N | 6W | 25 |
| 16 | 424959 | TM16 | 2013-0937962 | 6 N | 6W | 25 |
| 17 | 424960 | TMIT | 2013-0937963 | 6N | 6W | 25 |
| 18 | 425055 | TM18 | 2013-0937964 | 6 N | 6W | 26 |
| 19 | 425056 | TM19 | 2013-0937965 | 6N | bu | 35 |
| 10 | 425057 | TMZO | 2013-0937966 | 6N | 6W | 35 |
| 21 | 425058 | | 2013-0937967 | 6 N | 6W | 35 |
| 22 | 425238 | TM 22 | 2013-0937968 | 6N | 6W | 2.5 |
| 23 | 425 239 | TM 23 | 2013-0937969 | 6N | 6W | 75 |
| 24 | 425240 | TM24 | 2013-0937970 | 6N | 6W | 25 |
| 25 | 425241 | TM 25 | 2013-093797/ | 6N | 6W | 25 |
| 26 | 428309 | TM26 | 2014-0442627 | 6 N | 6W | 36 |
| 27 | 428310 | TM 27 | 2014-0442628 | 6N | 6W | 36 |
| 28 | 428311 | TM 28 | 2014-0442629 | 6N | 5W | 3/ |
| 19 | 428312 | TM 29 | 2014-0442630 | 6N | 5W | 31 |

Form MCF114 Revised June 2005

May be used with the following forms for listing additional mining claims: Check One.

- ☐ Affidavit of Performance of Annual Work
- ☐ Maintenance Fee Payment
- □ Notice of Intent to Hold Mining Claims
- Notice of Non-Liability for Labor and Materials Furnished

| BLM Date Stamp | | PHOENIX. ARIZO | 2014 AUG 22 A IC | M AZ STATE OF |
|----------------------|--|----------------|------------------|---------------|
|----------------------|--|----------------|------------------|---------------|

| LINE NO. NUMBER CLAIM/SITE NAME COUNTY RECORDER DATA (If available) 30 429313 TM30 | | | | | | 2 | Ö |
|--|----|--------|-----------------|--|-----|-----|-------|
| 31 428314 TM3/ 2014-0442632 6N 5W 3, 32 428315 TM32 2014-0442633 6N 5W 3, 34 428317 TM36 2014-0442635 6N 5W 3, 35 428318 TM37 2014-0442635 6N 5W 3, 36 428319 TM39 2014-0442637 6N 6W 36 37 428320 TM40 2014-0442638 6N 6W 36 38 428321 TM42 2014-0442639 6N 6W 36 39 428322 TM43 2014-0442640 6N 6W 36 40 428323 TM44 2014-0442641 6N 6W 25 42 428324 TM45 2014-0442642 6N 6W 25 42 428325 TM46 2014-0442644 6N 6W 25 42 428326 TM47 2014-0442644 6N 6W 26 43 428327 TM48 2014-0442645 6N 6W 26 44 428327 TM48 2014-0442645 6N 6W 26 44 428328 TM49 2014-0442645 6N 6W 26 45 428328 TM49 2014-0442647 6N 6W 26 45 428329 TM50 2014-0442647 6N 6W 25 47 428330 TM50 2014-0442647 6N 6W 25 47 47 47 428330 TM50 2014-0442647 6N 6W 25 47 47 47 47 47 47 47 47 47 47 47 47 47 | | | CLAIM/SITE NAME | | TWP | D | -⊗E0H |
| 32 428315 TM 32 2014-0442633 6N 5W 33 428316 TM 33 2014-0442634 6N 5W 3 3 3 428317 TM 36 2014-0442635 6N 5W 3 3 3 428318 TM 37 2014-0442635 6N 5W 31 36 428319 TM 39 2014-0442637 6N 6W 36 37 428320 TM 40 2014-0442638 6N 6W 36 38 428321 TM 42 2014-0442639 6N 6W 36 39 428322 TM 43 2014-0442640 6N 6W 36 40 428323 TM 44 2014-0442640 6N 6W 25 42 428324 TM 45 2014-0442642 6N 6W 25 42 428325 TM 46 2014-0442644 6N 6W 25 43 428326 TM 47 2014-0442644 6N 6W 26 43 428327 TM 48 2014-0442646 6N 6W 26 44 428327 TM 48 2014-0442646 6N 6W 26 44 428328 TM 49 2014-0442646 6N 6W 26 44 428328 TM 49 2014-0442646 6N 6W 26 44 428329 TM 50 2014-0442647 6N 6W 25 44 428330 TM 50 2014-0442647 6N 6W 25 44 44 428330 TM 50 2014-0442647 6N 6W 25 44 44 44 44 44 44 44 44 44 44 44 44 44 | 30 | 428313 | TM30 | 2014-0442631 | 6N | 5W | 3/ |
| 32 428315 TM 32 2014-0442633 6N 5W 3, 33 428316 TM 33 2014-0442634 6N 5W 3, 34 428317 TM 36 2014-0442635 6N 5W 3, 35 428318 TM 37 2014-0442636 6N 5W 3, 36 428319 TM 39 2014-0442637 6N 6W 36 37 428320 TM 40 2014-0442638 6N 6W 36 38 428321 TM 42 2014-0442639 6N 6W 36 39 428322 TM 43 2014-0442640 6N 6W 36 40 428323 TM 44 2014-0442640 6N 6W 25 42 428324 TM 45 2014-0442642 6N 6W 25 42 428325 TM 46 2014-0442643 6N 6W 25 43 428326 TM 47 2014-0442644 6N 6W 26 43 428327 TM 48 2014-0442645 6N 6W 26 44 428327 TM 48 2014-0442646 6N 6W 26 44 428327 TM 48 2014-0442646 6N 6W 26 44 428327 TM 48 2014-0442646 6N 6W 26 44 428329 TM 50 2014-0442646 6N 6W 26 47 428329 TM 50 2014-0442647 6N 6W 26 47 428329 TM 50 2014-0442647 6N 6W 25 47 428330 TM 50 2014-0442647 6N 6W 25 47 47 428330 TM 50 2014-0442647 6N 6W 25 47 47 428330 TM 50 2014-0442647 6N 6W 25 47 47 428330 TM 50 2014-0442647 6N 6W 25 47 47 428330 TM 50 2014-0442647 6N 6W 25 47 47 428330 TM 50 2014-0442647 6N 6W 25 47 47 428330 TM 50 2014-0442647 6N 6W 25 47 47 47 47 47 47 47 47 47 47 47 47 47 | 31 | 428314 | TM3/ | 2014-0442632 | 6N | 5W | 31 |
| 34 428317 TM36 2014-0442635 6N 5W 31 35 428318 TM37 2014-0442636 6N 5W 31 31 36 428319 TM39 2014-0442638 6N 6W 36 37 428320 TM40 2014-0442638 6N 6W 36 38 428321 TM42 2014-0442639 6N 6W 36 39 428322 TM43 2014-0442640 6N 6W 25 40 428323 TM44 2014-0442641 6N 6W 25 42 428325 TM45 2014-0442642 6N 6W 25 42 428325 TM46 2014-0442643 6N 6W 25 44 428327 TM48 2014-0442644 6N 6W 26 44 428327 TM48 2014-0442645 6N 6W 26 45 428328 TM49 2014-0442645 6N 6W 25 45 428328 TM49 2014-0442646 6N 6W 25 45 428328 TM49 2014-0442646 6N 6W 25 45 428328 TM49 2014-0442646 6N 6W 25 47 428329 TM50 2014-0442646 6N 6W 25 47 428329 TM50 2014-0442647 6N 6W 25 47 428330 TM50 2014-0442647 6N 6W 25 | 32 | 428315 | TM32 | 2014-0442633 | GN | 54 | 3/ |
| 35 428318 TM37 Z014-0442636 6N 5W 31 36 428319 TM39 2014-0442637 6N 6W 36 37 428320 TM40 2014-0442638 6N 6W 36 38 428321 TM42 2014-0442639 6N 6W 36 39 428322 TM43 2014-0442640 6N 6W 36 40 428323 TM44 2014-0442640 6N 6W 25 41 428324 TM45 2014-0442642 6N 6W 25 42 428325 TM46 2014-0442643 6N 6W 25 43 428326 TM47 2014-0442643 6N 6W 26 44 428327 TM48 2014-0442644 6N 6W 26 45 428328 TM49 2014-0442646 6N 6W 26 46 428329 TM50 2014-0442646 6N 6W 26 47 428330 TM50 2014-0442646 6N 6W 25 | 33 | 4283/6 | TM 33 | 2014-0442634 | 6N | 5W | 31 |
| 36 428319 TM39 2014-0442637 6N. 6W 36 37 428320 TM40 2014-0442638 6N 6W 36 38 428321 TM42 2014-0442639 6N 6W 36 39 428322 TM43 2014-0442640 6N 6W 36 40 428323 TM44 2014-0442641 6N 6W 25 41 428324 TM45 2014-0442642 6N 6W 25 42 428325 TM46 2014-0442643 6N 6W 25 43 428326 TM47 2014-0442644 6N 6W 26 44 428327 TM48 2014-0442645 6N 6W 26 45 428328 TM49 2014-0442646 6N 6W 26 46 428329 TM50 2014-0442646 6N 6W 25 47 428330 TM50 2014-0442647 6N 6W 25 | 34 | 428317 | TM36 | 2014-0442635 | 6N | 5W | 3/ |
| 36 428319 TM 39 2014-0442637 6N. 6W 36 37 428320 TM 40 2014-0442638 6N 6W 36 38 428321 TM 42 2014-0442639 6N 6W 36 39 428322 TM 43 2014-0442640 6N 6W 36 40 428323 TM 44 2014-0442647 6N 6W 25 41 428324 TM 45 2014-0442642 6N 6W 25 42 428325 TM 46 2014-0442643 6N 6W 26 43 428326 TM 47 2014-0442644 6N 6W 26 44 428327 TM 48 2014-0442645 6N 6W 26 45 428328 TM 49 2014-0442646 6N 6W 26 46 428329 TM 50 2014-0442646 6N 6W 25 47 428320 TM 50 2014-0442646 6N 6W 25 47 428320 TM 50 2014-0442646 6N 6W 25 | 35 | 428318 | TM37 | 2014-0442636 | 6N | 5W | 31 |
| 38 428321 TM42 2014-0442639 6N 6W 36 39 428322 TM43 2014-0442640 6N 6W 36 40 428323 TM 44 2014-0442641 6N 6W 25 41 428324 TM45 2014-0442642 6N 6W 25 42 428325 TM 46 2014-0442643 6N 6W 26 43 428326 TM 47 2014-0442644 6N 6W 26 44 428327 TM 48 2014-0442645 6N 6W 26 45 428328 TM49 2014-0442646 6N 6W 26 46 428329 TM50 2014-0442646 6N 6W 26 47 428330 TM50 2014-0442647 6N 6W 25 | 36 | 428319 | TM 39 | | 6N. | 6W | 36 |
| 39 428322 TM 43 2014-0442640 6N 6W 36 40 428323 TM 44 2014-0442641 6N 6W 25 41 428324 TM 45 2014-0442642 6N 6W 25 42 428325 TM 46 2014-0442643 6N 6W 26 43 428326 TM 47 2014-0442644 6N 6W 26 44 428327 TM 48 2014-0442645 6N 6W 26 45 428328 TM 49 2014-0442646 6N 6W 26 46 428329 TM 50 2014-0442646 6N 6W 25 47 428330 TM 50 2014-0442647 6N 6W 25 | 37 | 428320 | TM 40 | 2014-0442638 | 6N | 6W | 36 |
| 39 428322 TM 43 2014-0442640 6N 6W 36 40 428323 TM 44 2014-0442641 6N 6W 25 41 428324 TM 45 2014-0442642 6N 6W 25 42 428325 TM 46 2014-0442643 6N 6W 26 43 428326 TM 47 2014-0442644 6N 6W 26 44 428327 TM 48 2014-0442645 6N 6W 26 45 428328 TM 49 2014-0442646 6N 6W 26 46 428329 TM 50 2014-0442646 6N 6W 25 47 428330 TM 50 2014-0442647 6N 6W 25 | 38 | 428321 | TM42 | 2014-0442639 | 62 | BW | 36 |
| 40 428323 TM 44 2014-0442641 6N 6W 25 41 428324 TM 45 2014-0442642 6N 6W 25 42 428325 TM 46 2014-0442643 6N 6W 26 43 428326 TM 47 2014-0442644 6N 6W 26 44 428327 TM 48 2014-0442645 6N 6W 26 45 428328 TM 49 2014-0442646 6N 6W 26 46 428329 TM 50 2014-0442646 6N 6W 25 47 428330 TM 50 2014-0442647 6N 6W 25 | 39 | 428322 | TM 43 | 2014-0442640 | 610 | 6W | 36 |
| 41 428324 TM 45 2014-0442642 6N 6W 25 42 428325 TM 46 2014-0442643 6N 6W 26 43 428326 TM 47 2014-0442644 6N 6W 26 44 428327 TM 48 2014-0442645 6N 6W 26 45 428328 TM 49 2014-0442646 6N 6W 26 46 428329 TM 50 2014-0442646 6N 6W 25 47 428330 TM 50 2014-0442647 6N 6W 25 | 40 | 428323 | TM 44 | 2014-0442641 | 6N | 6W | 25 |
| 42 428325 TM 46 2014-0442643 6N 6W 26 43 428326 TM 47 2014-0442644 6N 6W 26 44 428327 TM 48 2014-0442645 6N 6W 26 45 428328 TM 49 2014-0442646 6N 6W 26 46 428329 TM 50 2014-0442647 6N 6W 25 47 428330 TM 50 2014-0442647 6N 6W 25 | 41 | 428324 | TM 45 | 2014-0442642 | GN | 6W | 25 |
| 43 428326 TM 47 2014-0442644 6N 6W 26 44 428327 TM 48 2014-0442645 6N 6W 26 45 428328 TM 49 2014-0442646 6N 6W 26 46 428329 TM 50 2014-0442647 6N 6W 25 47 428330 TM 50 2014-0442647 6N 6W 25 | 42 | 428325 | TM 46 | | 6N | bw | 26 |
| 44 428327 TM 48 2014-0442645 6N 6W Z6 45 428328 TM 49 2014-0442646 6N 6W Z6 46 428329 TM 50 2014-0442647 6N 6W 25 47 428330 TM 50 2014-0442647 6N 6W 25 | 43 | 428326 | TM 47 | | 6N | 6W | |
| 45 428328 1M49 2014-0442646 6N 6W 26 46 428329 TM50 2014-0442647 6N 6W 25 47 428330 TMS/ 2014-0442647 6N 6W 25 | 44 | 428327 | TM 48 | | 6N | 6W | |
| 46 428329 TM50 2014-0442647 6N 6W 25 | 45 | 428328 | TM49 | | bri | | |
| 7 (428330 TMS) 7011-01110 (110) | 46 | 428329 | TMSO | The second secon | 6N | | |
| 1014-044 2040 1010 10W 10E | 47 | 428330 | TMS/ | 2014-0442648 | 6N | św. | 25 |
| 48 428331 TM 52 2014-0442649 6N 5W 30 | 48 | 428331 | TM 52 | | | | |



Form MCF114 Revised June 2005

| | | | · · | | | + + + + + | | |
|--|-------------------|---------------|-----------------|------------|----------------------|-----------|------------------|--------|
| S | UPPL | EMENTAL AT | TACHMENT | | | | | |
| May be used with the following forms for listing additional mining claims: Check One. Affidavit of Performance of Annual Work Maintenance Fee Payment Notice of Intent to Hold Mining Claims Notice of Non-Liability for Labor and Materials Furnished | | | | | BLM Date Stamp | : | PHOENIX, ARIZONA | OEIVEU |
| | LINE NO. | AMC NUMBER | CLAIM/SITE NAME | COUNTY REC | | TWP | RNG | SEC |
| | 49 | 428337 | TM53 | 2014-044 | 2650 | 6N | 5W | 30 |
| | | | | | | | | |
| | | | | | | | | |
| | | | | | | | | |
| | | | | | | | | |
| | | | | | | | | |
| | | | | | | | | |
| | | | | | | | | |
| | | | | | | | | |
| | | | | | | | | |
| | | | | | | | | |
| | 7-1-1-1-1-1-1-1-1 | | | | | | | |
| | | | · | | | | | |
| | | | | | | | | |
| | | | | | | | | |
| | | | | | | | | |
| | | | | | | | | |

Form MCF114 Revised June 2005



United States Department of the Interior

· Bureau of Land Management

Receipt

LANDS/RECREATION & PLANNING ONE N CENTRAL AVE

PHOENIX, AZ 85004 -2203 Phone: 602-417-9200

No:

3108958

Transaction #: 3200642

Date of Transaction: 08/22/2014

CUSTOMER:

VULTURE PEAK GOLD INC

3370 N HAYDEN RD

STE 123-515

SCOTTSDALE, AZ 85251-6632 US

| LINE # | QTY | DESCRIPTION | REMARKS | UNIT PRICE | TOTAL |
|-------------------|------|----------------------------|--------------------|---------------|---------|
| 1 | 1.00 | IN ITE TO CIT ATT CONTENTS | MAINT (49) 2015 | - n/a - | 7595.00 |
| TOTAL: \$7,595.00 | | | | | |

| | PAYMENT INFORMATION | | | | | |
|---------|---|---|------------|------------|--|--|
| NOTE: I | NOTE: Items will appear on credit card statement as "Bureau of Land Mgmt CO". | | | | | |
| 1 | AMOUNT: | NT: 7595.00 POSTMARKED: N/A | | | | |
| | TYPE: | CREDIT CARD | RECEIVED: | 08/22/2014 | | |
| | | VULTURE PEAK GOLD INC 3370 N HAYDEN RD STE 123-515 SCOTTSDALE AZ 85251-6632 US | | | | |
| | CARD NO: | XXXXXXXXXXX5982 | AUTH CODE: | 212271 | | |
| | NAME ON CARD: | MICHAEL R SMITH | | | | |
| | EXPIRES: | 12/2016 | | | | |
| | SIGNATURE: | | | | | |

| REMARKS | |
|---------|--|
| | |

This receipt was generated by the automated BLM Collections and Billing System and is a paper representation of a portion of the official electronic record contained therein.

NOTICE!!

These documents have been scanned! Do not place un-scanned documents beneath this notice! Do not remove this notice from this file!

> GPO Jacket No. 560-102 Print Order 61540 Rise Business Services, LLC Job=AZ15 5/10/2019



Box Number = AZ15037



Claim Begin-End: AMC425055-AMC425058

6 Location Notices-Amendments and Supporting Documents



MINING CLAIM STATUS REPORT

| DATA | TP Checked by |
|--|--|
| ENTERED 10/29/20/3 | GEO Checked by |
| LEAD SERIAL NUMBER AMC 42506 | 5 thru AMC 425058 |
| # OF CLAIMS & TYPE | CHARGES |
| #LODE | Location Fee @ $$34 = $ /36$ |
| #PLACER | Processing Fee @ \$15 = \$ 60 |
| # ASSOCIATION PLACER | Maintenance Fee @ $$140 = 560 |
| # MILL SITE | Overage (+) \$ |
| # TUNNEL SITE | Shortage(-) \$ |
| | Other Fees \$ |
| | TOTAL \$ 7 5 6 |
| TOTAL CLAIM ACREAGE? 20 | |
| # OF LOCATORS? | |
| DOCUMENTS RECEIVED VIA - | TIMELY FILED? |
| Over-the-Counter (x) Mail () | Yes (X') No () |
| LEGAL DESCRIPTION - T 06 N R 0 | 6W SEC 026,035, |
| T R | SEC |
| | SEC |
| | SEC |
| BLM (x) FOREST SERVICE () | SUBJ TO PL 359: Yes () No () |
| WILDERNESS AREA: No () Yes () | |
| SPLIT ESTATE - N/A () SX () PX () SR | RHA () OTHER () |
| Proper Notice Filed if Located on SHRA | Lands? N/A () Yes () No () |
| RECONVEYED MINERALS ON BLM LANDS REQUIRE | OPENING ORDERS FROM 1944 TO 1993 - |
| Open to Entry on: | N/A () |
| COMMENTS/STATUS - VOID () PARTIALLY V | /OID () PVT MINERALS () WITHDRAWN LANDS () |
| OTHER () | |
| | |
| | |
| | |
| Claimant acknowledges that portions of the follo | wing claims(s) site(s) may be void or voidable. |
| | |
| Printed Name of Claimant | Signature of Claimant |
| ****** FINAL A | DJUDICATION ************************************ |
| DATE 429/14 | INITIALSAT |
| | |

When recorded return to: Vulture Peak Gold Inc. 3370 N. Hayden Rd., Ste. 123-515 Scottsdale, AZ 85251



| NOTICE IS HEREBY GIVEN that the | | | 20 |
|--|--|-----------------------|---|
| NOTICE IS HEREBY GIVEN that the | LOCATION NOTICE FOR LODE MINING CLAIM | | M. A. A. P. P. H. C. P. |
| by Vulture Peak Gold Inc. whose current mailing address is 3370 N. Hayden Rd., Ste. 123-515 Scottsdale, AZ 85251 The general course of this claim is \(\frac{N79}{W} \) and it is situated in \(\frac{M47/cop4}{M47/cop4} \) feet in length and \(\frac{600}{600} \) feet in width. This claim runs from the location monument on which this location notice is posted approximately \(\frac{1490}{1490} \) feet in a \(\frac{77}{800} \) will direction to the \(\frac{westerny}{400} \) end line. This claim is marked by six monuments, one at each corner and one at the center of each end line of the claim. The location monument on which this notice is posted is situated within Section \(\frac{76}{26} \). Township \(\frac{6}{2} \). N. Range \(\frac{6}{2} \) W. Gila Salt River Base and Meridian, Arizona and this claim encompasses portion of the following quarter section \(\frac{14}{26} \), section \(\frac{14}{26} \), Township \(\frac{14}{26} \) and Range \(\frac{15}{26} \). Section \(\frac{16}{26} \), Section \(\frac{16}{26} \), Township \(\frac{16}{26} \) and Range \(\frac{15}{26} \). Section \(\frac{16}{26} \), Township \(\frac{16}{26} \) and Range \(\frac{15}{26} \). Section \(\frac{16}{26} \), Section \(\f | NOTICE IS HEREBY GIVEN that the | BLM | FOE ZSI P 2: |
| by Vulture Peak Gold Inc. whose current mailing address is 3370 N. Hayden Rd., Ste. 123-515 Scottsdale, AZ 85251 The general course of this claim is \(\textit{N79} \) w and it is situated in \(\textit{M97} \) feet in width. This claim runs from the location monument on which this location notice is posted approximately \(\textit{1490} \) feet in a \(\textit{790} \) feet in a \(\texti | lode mining claim has been located | Date Stamp | A AM |
| Scottsdale, AZ 85251 The general course of this claim is | by Vulture Peak Gold Inc. whose current mailing | 1 | |
| The general course of this claim is \(\begin{align*} N \) 7 \\ \ \ \ \ \ \ \ \ \ \ \ \ \ \ \ \ | address is 3370 N. Hayden Rd., Ste. 123-515 | | 38 30. |
| The general course of this claim is \(\begin{align*} N \) 7 \\ \ \ \ \ \ \ \ \ \ \ \ \ \ \ \ \ | Scottsdale, AZ 85251 | | * |
| feet in length and 600 feet in width. This claim runs from the location monument on which this location notice is posted approximately 1490 feet in a direction to the westernend line and 10 feet in a direction to the earlierly end line. This claim is marked by six monuments, one at each corner and one at the center of each end line of the claim. The location monument on which this notice is posted is situated within Section 26. Township 6. N. Range 6 W, Gila Salt River Base and Meridian, Arizona and this claim encompasses portion of the following quarter section (s), section (s), Township (s) and Range (s) 55 1/4, section 26, Township Gila Salt River Base and Meridian, Arizona. The locality of this claim with reference to some natural object or permanent monument and additional informatic (if any) concerning its locality are as follows: 1 mile 100 Miles 100 Mile | | and it is situated in | Maricopa |
| from the location monument on which this location notice is posted approximately 1490 feet in a feet in a direction to the wester feed line and 10 feet in a direction to the direction to the line and 10 feet in a direction to the direction to the line and 10 feet in a direction to the line | County, Arizona. This claim isfeet in length and | 600 feet in v | width. This claim runs |
| direction to the westerned line and 10 feet in a direction to the each line of the claim. The location monument on which this notice is posted is situated within Section 26 , Township 6 | | | |
| end line. This claim is marked by six monuments, one at each corner and one at the center of each end line of the claim. The location monument on which this notice is posted is situated within Section | 79°W direction to the Wester Wend line and 10 feet in | a \$779 E / direc | ction to the |
| end line of the claim. The location monument on which this notice is posted is situated within Section | | | ** |
| N, Range 6 W, Gila Salt River Base and Meridian, Arizona and this claim encompasses portion of the following quarter section (s), section (s), Township (s) and Range (s) SE 1/4, Section Z6, T6N, R6W Gila Salt River Base and Meridian, Arizona. The locality of this claim with reference to some natural object or permanent monument and additional information (if any) concerning its locality are as follows: / mr//t NW of Vulture Mi've DATED AND POSTED on the ground this 19 day of September , 20 13. LOCATOR (s) Vulture Peak Gold Inc., Michael R, Smith (Agent) | end line of the claim. | | |
| of the following quarter section (), section (), Township () and Range () SE 1/4, Section 26, TGN, RGW Gila Salt River Base and Meridian, Arizona. The locality of this claim with reference to some natural object or permanent monument and additional information (if any) concerning its locality are as follows: / m//t ww f Vulture Mi've DATED AND POSTED on the ground this 19 day of September , 20 13. LOCATOR (s) Vulture Peak Gold Inc., Michael R, Smith (Agent) | The location monument on which this notice is posted is situated within | Section 26 | , Township6 |
| Gila Salt River Base and Meridian, Arizona. The locality of this claim with reference to some natural object or permanent monument and additional information (if any) concerning its locality are as follows: / mi/t ww f Vulture Mine DATED AND POSTED on the ground this 19 day of September , 20 13. LOCATOR (s) Vulture Peak Gold Inc., Michael R. Smith (Agent) Form MCF100 | N, Range 6, W, Gila Salt River Base and Meridian, Ariz | zona and this claim | encompasses portions |
| Gila Salt River Base and Meridian, Arizona. The locality of this claim with reference to some natural object or permanent monument and additional information (if any) concerning its locality are as follows: / mi/t ww f Vulture Mine DATED AND POSTED on the ground this 19 day of September , 20 13. LOCATOR (s) Vulture Peak Gold Inc., Michael R. Smith (Agent) Form MCF100 | of the following quarter section (﴿), section (﴿), Township (﴾ and Range | E (8) . SE 1/4, | section 26, |
| Gila Salt River Base and Meridian, Arizona. The locality of this claim with reference to some natural object or permanent monument and additional information (if any) concerning its locality are as follows: / m//t / ww f / w//twre / // // // // // // // // // // // // | - 4 4 . | | |
| The locality of this claim with reference to some natural object or permanent monument and additional information (if any) concerning its locality are as follows: / mi/t ww of Vulture Mine DATED AND POSTED on the ground this 19 day of September , 20 13. LOCATOR (s) Vulture Peak Gold Inc., Michael R. Smith (Agent) Form MCF100 | | | |
| (if any) concerning its locality are as follows: / mi/t ww of Vulture Mine DATED AND POSTED on the ground this 19 day of September , 20 13. LOCATOR (s) Vulture Peak Gold Inc., Michael R. Smith (Agent) Form MCF100 | | enent monument an | od additional information |
| DATED AND POSTED on the ground this | | | |
| DATED AND POSTED on the ground this / day ofSeptember , 20_13 LOCATOR (s) Vulture Peak Gold Inc., Michael R. Smith (Agent) Form MCF100 | (if any) concerning its locality are as follows: / M//C / C | -1 001/100 | - 7/146 |
| DATED AND POSTED on the ground this / day ofSeptember , 20_13 LOCATOR (s) Vulture Peak Gold Inc., Michael R. Smith (Agent) Form MCF100 | | | |
| DATED AND POSTED on the ground this / day ofSeptember , 20_13 LOCATOR (s) Vulture Peak Gold Inc., Michael R. Smith (Agent) Form MCF100 | | | ************************************** |
| LOCATOR (s) Vulture Peak Gold Inc., Michael R. Smith (Agent) Form MCF100 | DATED AND POSTED on the ground this 19 day of Septem | iber 20.13 | |
| Form MCF100 | | , 20 | |
| | LOCATOR (5) VUITURE PEAK GOID INC., MICRAEI R. SMITH (Agent) | × = = = 12 | W |
| | Mariana | | Revised July 2005 |

This form is available from the Arizona Department of Mines & Mineral Resources and may be reproduced.

| | MINING CLAIM MAF | Lode X Placer |
|--------------------------------|------------------------|---|
| N79°W 1500' & TM18 15061 | 3-11N 000 | Section 31 L TEN, R5W |
| 2/1/s | 570°E | V 2 |
| | SW SE | RECEIVED LM. RZ STATE OFFICE 2013 SEP 23 A 10: 38 PHOENIX, AZ |
| | Section 36 TEN, REW | |
| COLUN | A/ | aim, which is located in Section (s) Sila and Salt River Base and Meridian, |

This form is available from the Arizona Department of Mines & Mineral Resources and may be reproduced

Form MCF100a Revised July 2005

When recorded return to: Vulture Peak Gold Inc. 3370 N. Hayden Rd., Ste. 123-515



Scottsdale, AZ 85251 LOCATION NOTICE FOR LODE MINING CLAIM BLM Date lode mining claim has been located Stamp by Vulture Peak Gold Inc. whose current mailing address is 3370 N. Hayden Rd., Ste. 123-515 Scottsdale, AZ 85251 and it is situated in Maricopa The general course of this claim is $N79^{\circ}W$ 600 County, Arizona. This claim is 1500 feet in length and feet in width. This claim runs from the location monument on which this location notice is posted approximately 1490 feet in a direction to the wester Wend line and 10 feet in a 579 E direction to the end line. This claim is marked by six monuments, one at each corner and one at the center of each end line of the claim. The location monument on which this notice is posted is situated within Section 35N Range 6 W Gila Salt River Base and Meridian, Arizona and this claim encompasses portions of the following quarter section (s), section (s), Township (s) and Range (s) . SE 1/4 - + section 26 & Gila Salt River Base and Meridian, Arizona. The locality of this claim with reference to some natural object or permanent monument and additional information I wile NW of Vulture Mine (if any) concerning its locality are as follows: day of September DATED AND POSTED on the ground this LOCATOR (s) Vulture Peak Gold Inc., Michael R. Smith (Agent)

Form MCF100 Revised July 2005

This form is available from the Arizona Department of Mines & Mineral Resources and may be reproduced.

| \bigvee | MINING CLAIM MAP | Lode X Place |
|-------------------------------------|--|--|
| 1500' 1500' | and the state of t | Section 31 L TGN, R5W |
| 3 | S 579 E | BLM RECEI 2013 SEP 23 PHOEN |
| Section 35 TEN, REW | SW SE | INED FICE TATE OFFICE 3 A IO: 38 |
| | 5 | |
| | Section 36 TEN, REW | |
| above map depicts the6 '/copqCount | N Bonna 6 W/ | aim, which is located in Section (s) Sila and Salt River Base and Meridian, |

et between claim corners are as depicted on the map.

Form MCF100a Revised July 2005

This form is available from the Arizona Department of Mines & Mineral Resources and may be reproduced

When recorded return to: Vulture Peak Gold Inc. 3370 N. Hayden Rd., Ste. 123-515 Scottsdale, AZ 85251



| LOCATION NOTICE FOR LODE MINING CLAIM | | | | 201 | 50 |
|---|---|----------------|-----------|------------|--|
| NOTICE IS HEREBY GIVEN that the | BLM | | P | 2 | X. |
| lode mining claim has been located | Date Stamp | | 9 | SEP 2 | AZ S |
| by Vulture Peak Gold Inc. whose current mailing | | | X | 23 / | A SE |
| address is 3370 N. Hayden Rd., Ste. 123-515 | | | AZ | ΘĐ | 95 |
| Scottsdale, AZ 85251 | | | | <u>~~~</u> | E E |
| The deneral course of this claim to | | situated in | 14 | | opa |
| County Arizona. This claim is feet in length and | 300 | feet in | | This cla | im runs |
| from the location monument on which this location notice is posted ap | proximate | ly <u>1770</u> | <u></u> | et in a | |
| direction to the western/end line and 10 feet in | a 29/7 | E /dire | ection to | o the | |
| easterly end line. This claim is marked by six monuments, one a | t each co | rner and o | one at f | the cent | er of eac |
| | | | | | |
| end line of the claim. The location monument on which this notice is posted is situated within | n Section | 35 | _, Tow | nsnip _ | |
| A/ Range 6 W Gila Salt River Base and Meridian, Ar | rizona and | this clair | n enco | mpasse | s portion |
| of the following quarter section (%), section (%), Township (%) and Range | ne (26) . | UE14 | 580 | tion | 35, |
| of the following quarter section (s), section (s), rownship (s) and raining | , | | | | |
| TEN, REW | | 1 | - | | A CONTRACTOR OF THE PARTY OF TH |
| Gila Salt River Base and Meridian, Arizona. | | | | | |
| The leastify of this claim with reference to some natural object or perm | nanent mo | onument a | and add | ditional i | nformatio |
| (if any) concerning its locality are as follows: 1 wile Nu | 1 -A | Valte | ire | Min | e |
| (if any) concerning its locality are as follows: | | | | | as at |
| | | | - | | |
| | | | | | |
| DATED AND POSTED on the ground this day ofSepte | mber | , 20_13 | | | |
| LOCATOR (s) Vulture Peak Gold Inc., Michael R, Smith (Agent) | | | | 74.454 | |
| LOCATOR (S) VUILUIE FEAR GOLD THE MICHAELTS GITTLE CASTELL | | 7 | - | Form | MCF10 |
| The Marin | . *** | . 11 | ., | | July 200 |

This form is available from the Arizona Department of Mines & Mineral Resources and may be reproduced.

| \downarrow | MINING CLAIM MAP | Lode N Placer |
|------------------------|---------------------------------------|---|
| 79°W | | Section 31 L TGN, R5W |
| 9 TM 20 33 | 5 790 NN | |
| 211.5 | | BL.M. REP 2013 SEP |
| Jection 35 TEN, REW | SW SE | CEIVED Z STATE OFFICE 2 23, A 10, 3 DENIX, AZ |
| | h Section 36 | 3 C. |
| above map depicts the | T6N, R6W Scale: 1" = 2000 feet TM 20 | |
| | maning claim | , which is located in Section and Salt River Base and Meridian, |

This form is available from the Arizona Department of Mines & Mineral Resources and may be reproduced

Form MCF100a Revised July 2005

When recorded return to: Vulture Peak Gold Inc. 3370 N. Hayden Rd., Ste. 123-515 Scottsdale, AZ 85251



| | | | | - |
|---|--|--------------|----------------------------|-------------------|
| NOTICE IS HEREBY GIVEN that thelode mining claim has been located by whose current mailing | BLM Date Stamp | PHOENIX, AZ | SEP 23 A 10: 38 | . AZ STATE OFFICE |
| address is 3370 N. Hayden Rd., Ste. 123-515 | | | | ~ |
| Scottsdale, AZ 85251 | | | | |
| The general course of this claim is <u>N79°W</u> County, Arizona. This claim is <u>I500</u> feet in length and <u>6</u> | | | | |
| | | | | uns |
| from the location monument on which this location notice is posted app | roximately 14 | 90 feet i | n a | |
| 79°W direction to the westerlyend line and 10 feet in | | | | 7 |
| end line. This claim is marked by six monuments, one at | each corner an | d one at the | center o | f eacl |
| end line of the claim. | | | | |
| The location monument on which this notice is posted is situated within | Section 35 | , Townsh | p 6 | |
| N, Range 6 W, Gila Salt River Base and Meridian, Aria | | | | |
| | * | | | _ |
| of the following quarter section 🔊, section 🔌, Township 🕱 and Range | 00 NE 1/2 | t secti | on 5 | <u>ک</u> |
| TON, ROW | | | | |
| | rest de la del Componencia de la Compo | 855 (F-95) | | |
| Gila Salt River Base and Meridian, Arizona. | | | | |
| The locality of this claim with reference to some natural object or perma | | | | natio |
| (if any) concerning its locality are as follows: 1 mile Worth | Valture | Mine | | |
| | | | | φį. |
| | TANGAR TRANSPORTED AND AND AND AND AND AND AND AND AND AN | | Trondsoft transposition of | |
| | | | | |
| DATED AND POSTED on the ground this $19^{7/3}$ day of September 2 | ber , 20_13 | <u>3</u> . | | |
| LOCATOR (s) Vulture Peak Gold Inc., Michael R. Smith (Agent) | | * * * * * | . N. J. P. | |
| | | _ | | 7100 |
| My | | | orm MC sed July | |

This form is available from the Arizona Department of Mines & Mineral Resources and may be reproduced.

| V | 1 mile | Lode X Placer |
|------------------------|------------------------|-------------------------------------|
| | 3 | Section 31 L TGN, R5W |
| 179°W 1500' | S SZO NAV NE | • |
| 71/5001 | \$ 579°E | |
| | SW SE | B.L.M. AZ ZÓJ3 SEP |
| Section 35 TON, RGW | | CENTED STATE OF |
| | Section 36 TEN, REW | 0:38 |
| | Scale: 1" = 2000 feet | |
| above map depicts the | timing ciality | n, which is located in Section (8) |
| 1 | N, Range 6 W, Gila | a and Salt River Base and Meridian, |

This form is available from the Arizona Department of Mines & Mineral Resources and may be reproduced.

RUN TIME: 10:27 AM

Adm State: AZ

UNITED STATES DEPARTMENT OF INTERIOR
BUREAU OF LAND MANAGEMENT
GEOGRAPHIC REPORT WITH LAND
Sorted by Meridian Township Range

RUN DATE:

09/23/2013

Page 1 of 2

Serial Number:

293200

AZA 031779

Total Case Acres:

1.000

Casetype Case Disp

AUTHORIZED

14 0060N 0060W <u>Sect</u>

026 ALIQ

ALIQ

FF

035

Sect

026

035

035

ALIQ

Sur Typ Sur Num Suff Subdivision

ALL:

ALL;

Serial Number:

AZA 032607

Total Case Acres:

1.000

Casetype Case Disp

14 0060N

0060W

Sur Typ Sur Num Suff

<u>Subdivision</u>

PORTION OF:

Act Pend

Act Pend

Serial Number:

AZA 033383

Total Case Acres:

26.300

Casetype 286203

293200

<u>Case Disp</u> AUTHORIZED

AUTHORIZED

14 0060N

0060W Sect

Sur Typ Sur Num Suff
ALIQ

Subdivision SESW,S2SE;

Act Pend

Serial Number:

AZA 03338301

Total Case Acres:

39.450

Casetype 280004 Case Disp
AUTHORIZED

0060N

14

14

0060W Sect

Sur Typ Sur Num Suff

Subdivision
SESW.S2SE:

Act Pend

Serial Number:

AZA 035150

Total Case Acres:

1.000

Casetype Case Disp

0060N

0060W Sect

Sur Typ Sur Num Suff

<u>Subdivision</u>

Act Pend

293200 PENDING

026 FF

PORTION OF;

RUN TIME: 10:27 AM

Adm State: AZ

UNITED STATES DEPARTMENT OF INTERIOR
BUREAU OF LAND MANAGEMENT
GEOGRAPHIC REPORT WITH LAND
Sorted by Meridian Township Range

RUN DATE:

09/23/2013 Page 2 of 2

035 FF

PORTION OF;

DEPARTMENT OF INTERIOR BUREAU OF LAND MANAGEMENT

RUN DATE:

09/23/2013 Page 1 of 1

Input Parameters for Geographic Report with Land

System Id = CR

Admin State = AZ

Geo State =

Casetype Begins With

Case Disp Txt = AUTHORIZED, CANCELLED, EXPIRED, PENDING, REJECTED, RELINQUISHED, VOID, WITHDRAWN

Mer Twp Rng = 14 0060N 0060W

Section = 026, 035, 999

Mtrs =

Commodity =

Commodity Txt =

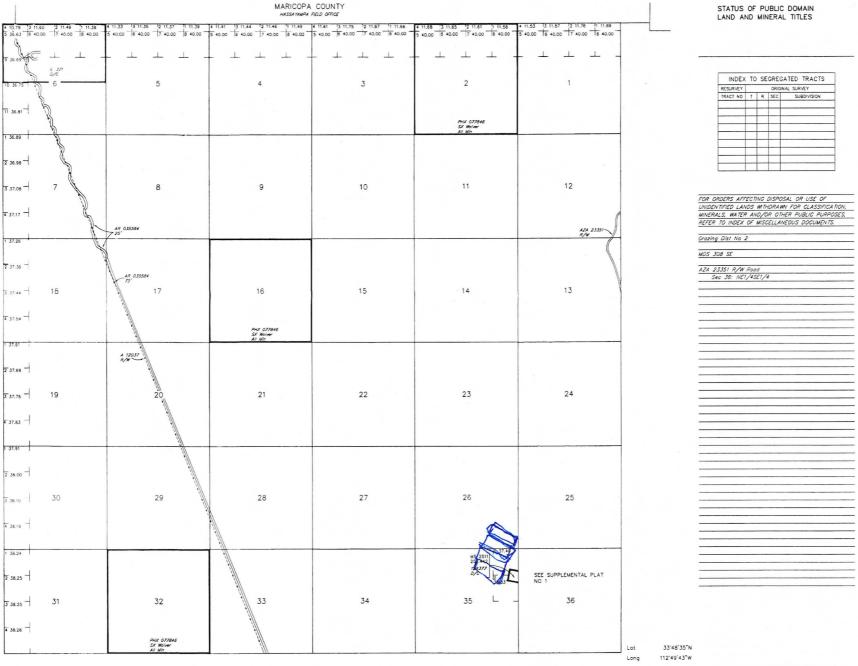
Pending Org =

Pend Org Decode =

Total Rows Returned:

7

TOWNSHIP 6 NORTH RANGE 6 WEST OF THE GILA AND SALT RIVER MERIDIAN, ARIZONA



SCALE in chains
10 5 0 10 20 30 60

WARNING STATEMENT
This plot is the Bureau's Record of Title, and should be used only as a graphic display of the township surely data. Records herein do not reflect title thompses which may have been effected by lateral movements of rivers or other badies of water. Refer to the codastrel surveys for official survey information.

CURRENT TO DSB GSR Mer
4-24-2009 PV T 6 N
R 6 W